

DROUIN GOLF CLUB

STAGE 1

Baw Baw Shire Council - PLA0133/18



LOCALITY PLAN
VIC ROADS REF: 96 F3

Principal

Sowsee Pty Ltd
9 Burke Street
Warragul, VIC, 3820

Important Note: Council has reviewed and accepted the design plans for construction. However, this acceptance does not relieve the design engineering firm submitting the documents from its responsibility for ensuring that designs and specifications meet the needs of the development and comply with IDM requirements, relevant Australian standards and relevant local, state and federal government legislation. Refer IDM Version 5.01, Clause 5.8.3 (as may be amended from time to time) for further details.

Drawing Index

- 1520-01-01 Locality Plan
- 1520-01-02 Layout Plan - 1
- 1520-01-03 Layout Plan - 2
- 1520-01-04 Layout Plan - 3
- 1520-01-05 Layout Plan - 4
- 1520-01-06 Intersection Detail Plan - 1
- 1520-01-07 Intersection Detail Plan - 2
- 1520-01-08 Typical Cross Sections
- 1520-01-09 Lip Profiles - 1
- 1520-01-10 Lip Profiles - 2
- 1520-01-11 Setout Information - 1
- 1520-01-12 Setout Information - 2
- 1520-01-13 Setout Information - 3
- 1520-01-14 Longitudinal Sections - 1
- 1520-01-15 Longitudinal Sections - 2
- 1520-01-16 Longitudinal Sections - 3
- 1520-01-17 Longitudinal Sections - 4
- 1520-01-18 Longitudinal Sections - 5
- 1520-01-19 Cross Sections - Kingston Heath Drive (Lot 101-103) CH16.422 - CH110.228
- 1520-01-20 Cross Sections - Kingston Heath Drive (Lot 101-103) CH134.129 - CH202.369
- 1520-01-21 Cross Sections - Osprey Street CH12.042 - CH43.995
- 1520-01-22 Cross Sections - Kingston Heath Drive (Lot 103-123) CH0.000 - CH132.632
- 1520-01-23 Cross Sections - Kingston Heath Drive (Lot 103-123) CH150.870 - CH262.595
- 1520-01-24 Cross Sections - Kingston Heath Drive (Lot 103-123) CH265.207 - CH370.996
- 1520-01-25 Cross Sections - Kingston Heath Drive (Lot 103-123) CH373.294 - CH480.149
- 1520-01-26 Cross Sections - Kingston Heath Drive (Lot 103-123) CH500.000 - CH640.000
- 1520-01-27 Cross Sections - Kingston Heath Drive (Lot 103-123) CH665.872 - CH753.284
- 1520-01-28 Cross Sections - Kingston Heath Drive (Lot 103-123) CH760.000 - CH854.840
- 1520-01-29 Cross Sections - Shoreacres Street CH12.825 - CH74.550
- 1520-01-30 Cross Sections - Riviera Street CH11.950 - CH62.396
- 1520-01-31 Cross Sections - Augusta Drive CH14.674 - CH65.890
- 1520-01-32 Cross Sections - Pinehurst Street CH18.227 - CH71.631
- 1520-01-33 Cross Sections - Royal Pines Drive CH132.697 - CH242.830
- 1520-01-34 Cross Sections - Kingston Heath Drive (Lot 124) CH20.000 - CH66.886
- 1520-01-35 Drainage Longitudinal Sections - 1
- 1520-01-36 Drainage Longitudinal Sections - 2
- 1520-01-37 Drainage Longitudinal Sections - 3
- 1520-01-38 Drainage Longitudinal Sections - 4
- 1520-01-39 Drainage Longitudinal Sections - 5
- 1520-01-40 Drainage Longitudinal Sections - 6
- 1520-01-41 Drainage Longitudinal Sections - 7
- 1520-01-42 Pit Schedule
- 1520-01-43 General Notes & Details
- 1520-01-44 Master Services Plan - 1
- 1520-01-45 Master Services Plan - 2
- 1520-01-46 Master Services Plan - 3
- 1520-01-47 Master Services Plan - 4
- 1520-01-48 Linemarking & Signage Plan - 1
- 1520-01-49 Linemarking & Signage Plan - 2
- 1520-01-50 Linemarking & Signage Plan - 3

TAYLOR MILLER CONSULTING

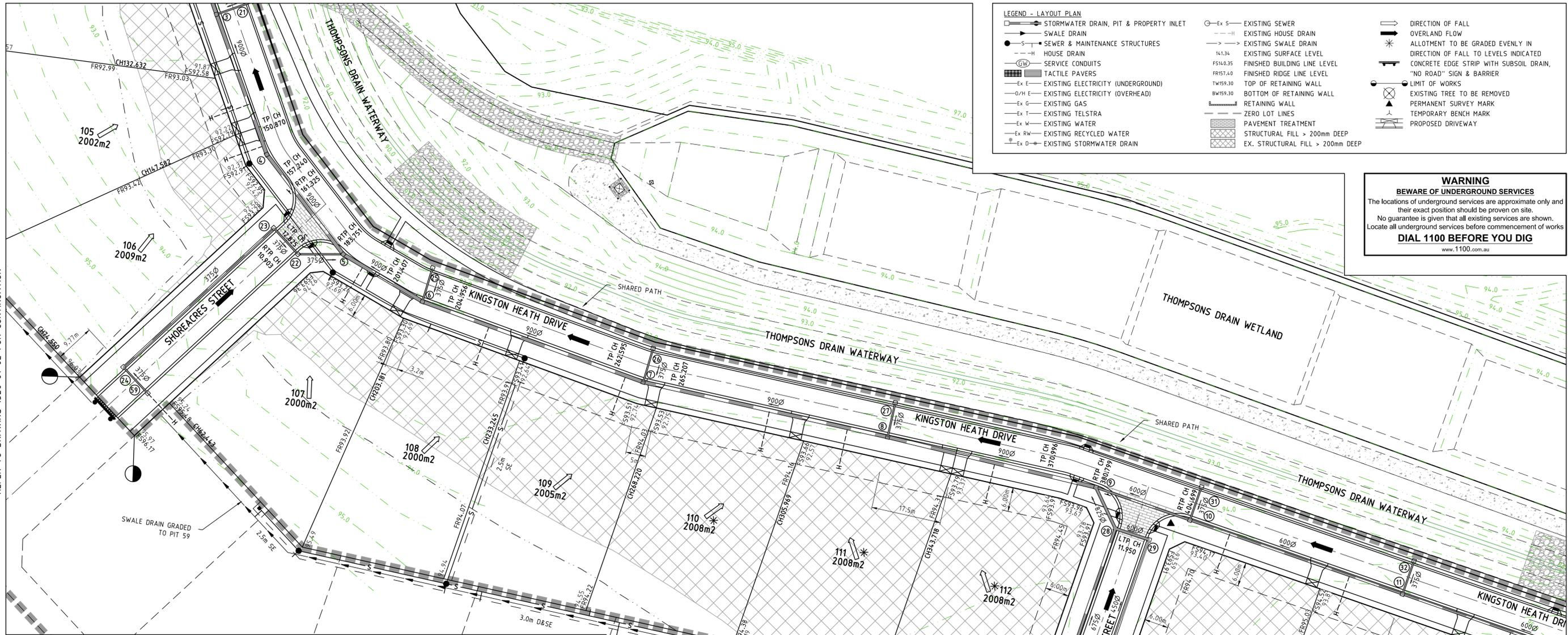
CIVIL ENGINEERING • PROJECT MANAGEMENT

Taylor Miller Pty Ltd
6/82 Smith Street
Warragul, VIC, 3820
e: info@taylormiller.com.au
w: www.taylormiller.com.au
A.B.N. 96 153 508 199

BAW BAW SHIRE COUNCIL
ACCEPTED
Ref No: ENG0010/20
Acceptance Date: 05/03/2020
Authorised Officer: SM

REFER TO DRAWING 1520-01-02 FOR CONTINUATION

REFER TO DRAWING 1520-01-04 FOR CONTINUATION



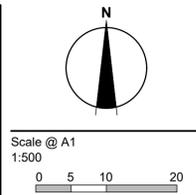
ROAD NAME	GAS		WATER		ELECTRICITY		TELSTRA	
	SIDE	OFFSET (m)	SIDE	OFFSET (m)	SIDE	OFFSET (m)	SIDE	OFFSET (m)
KINGSTON HEATH DRIVE (LOT 101 TO 103)	SOUTH	2.10	SOUTH	2.60	NORTH	2.30	NORTH	1.80
OSPREY STREET	WEST	2.10	WEST	2.60	EAST	2.30	EAST	1.80
KINGSTON HEATH DRIVE (LOT 103 TO 123)	SOUTH/WEST	2.10	SOUTH/WEST	3.90	SOUTH/WEST	3.10	SOUTH/WEST	2.60
SHOREACRES STREET	WEST	2.10	WEST	2.60	EAST	2.30	EAST	1.80
RIVIERA STREET	EAST	2.10	EAST	2.60	WEST	2.30	WEST	1.80
AUGUSTA DRIVE	EAST	2.10	EAST	2.60	WEST	2.30	WEST	1.80
PINEHURST STREET	EAST	2.10	EAST	2.60	WEST	2.30	WEST	1.80
ROYAL PINES DRIVE (NORTH OF KINGSTON HEATH DRIVE)	EAST	2.10	EAST	2.60	WEST	2.30	WEST	1.80
ROYAL PINES DRIVE (SOUTH OF KINGSTON HEATH DRIVE)	EAST	2.10	EAST	2.60	WEST	2.30	WEST	1.80
KINGSTON HEATH DRIVE (LOT 124)	SOUTH	10.00	SOUTH	10.50	NORTH	1.50	NORTH	1.00

ROAD NAME	ROAD CLASSIFICATION	RESERVE WIDTH (m)	ROAD WIDTH (m)			KERB TYPE		VERGE WIDTH (m)	
			LIP to LIP	INV to INV	BACK to BACK	NTH/WEST	STH/EAST	NTH/WEST	STH/EAST
KINGSTON HEATH DRIVE (LOT 101 TO 103)	ACCESS STREET	20.00	6.70	7.30	7.90	SM2-M	SM2-M	6.05	6.05
OSPREY STREET	ACCESS STREET	20.00	6.70	7.30	7.90	SM2-M	SM2-M	6.05	6.05
KINGSTON HEATH DRIVE (LOT 103 TO 123)	ACCESS STREET	16.00	6.70	7.30	7.75	B2	SM2-M	7.10	7.10
SHOREACRES STREET	ACCESS STREET	20.00	6.70	7.30	7.90	SM2-M	SM2-M	6.05	6.05
RIVIERA STREET	ACCESS STREET	20.00	6.70	7.30	7.90	SM2-M	SM2-M	6.05	6.05
AUGUSTA DRIVE	ACCESS STREET	20.00	6.70	7.30	7.90	SM2-M	SM2-M	6.05	6.05
PINEHURST STREET	ACCESS STREET	16.00	6.70	7.30	7.90	SM2-M	SM2-M	4.05	4.05
ROYAL PINES DRIVE (NORTH OF KINGSTON HEATH DRIVE)	ACCESS STREET	20.00	6.70	7.30	7.60	B2	B2	6.20	6.20
ROYAL PINES DRIVE (SOUTH OF KINGSTON HEATH DRIVE)	ACCESS STREET	20.00	6.70	7.30	7.90	SM2-M	SM2-M	6.05	6.05
KINGSTON HEATH DRIVE (LOT 124)	ACCESS LANE	16.00	3.00	-	-	-	-	2.00	2.00

REVISION	DATE	DES/DF	APPO
C	28.02.20	AC	KT
B	18.11.19	AC	KT
A	13.06.19	AC	KT

Principal
Sowsee Pty Ltd
9 Burke Street
Warragul, VIC, 3820

Designed
A.Cantwell
Drawn
A.Cantwell
Checked
M.Warry
Authorised
K.Taylor
Date
January, 2019



© Taylor Miller Pty Ltd
ABN 96 153 508 199
These designs and drawings are the copyright of Taylor Miller Pty Ltd.
The drawing shall not be reproduced or copied, in whole or part, without the written permission of Taylor Miller Pty Ltd.
The contents of this drawing are electronically generated, are confidential and may only be used for the purpose for which they are intended.

TAYLOR MILLER CONSULTING
CIVIL ENGINEERING • PROJECT MANAGEMENT

Taylor Miller Pty Ltd
6/82 Smith Street
Warragul, VIC, 3820
e: info@taylormiller.com.au
w: www.taylormiller.com.au
ABN 96 153 508 199

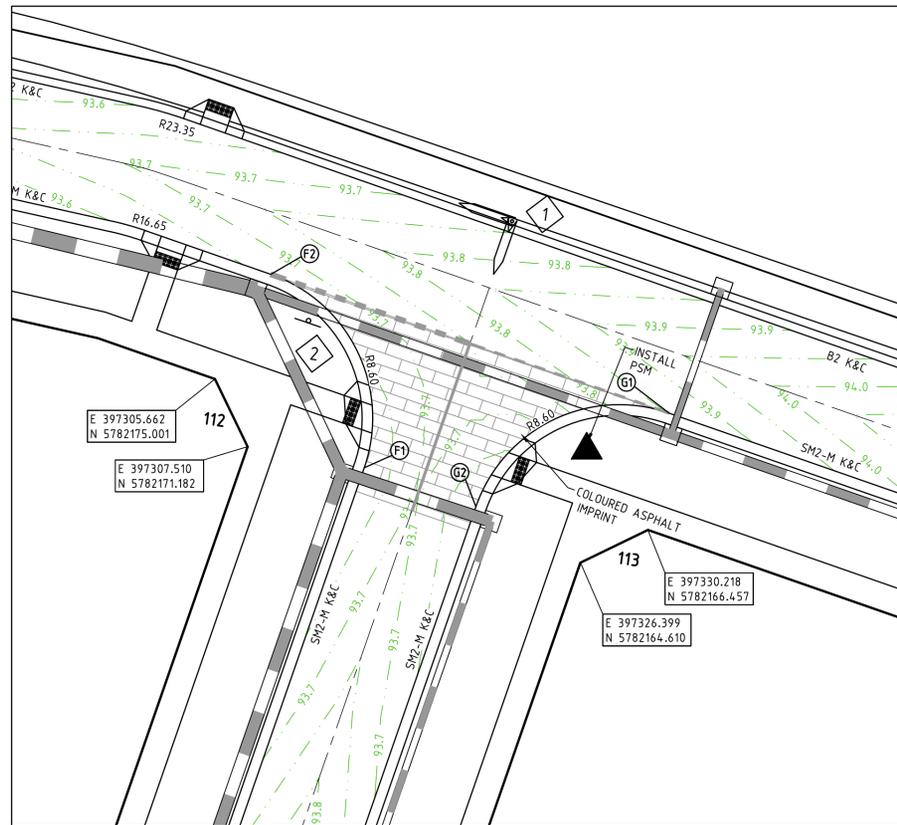
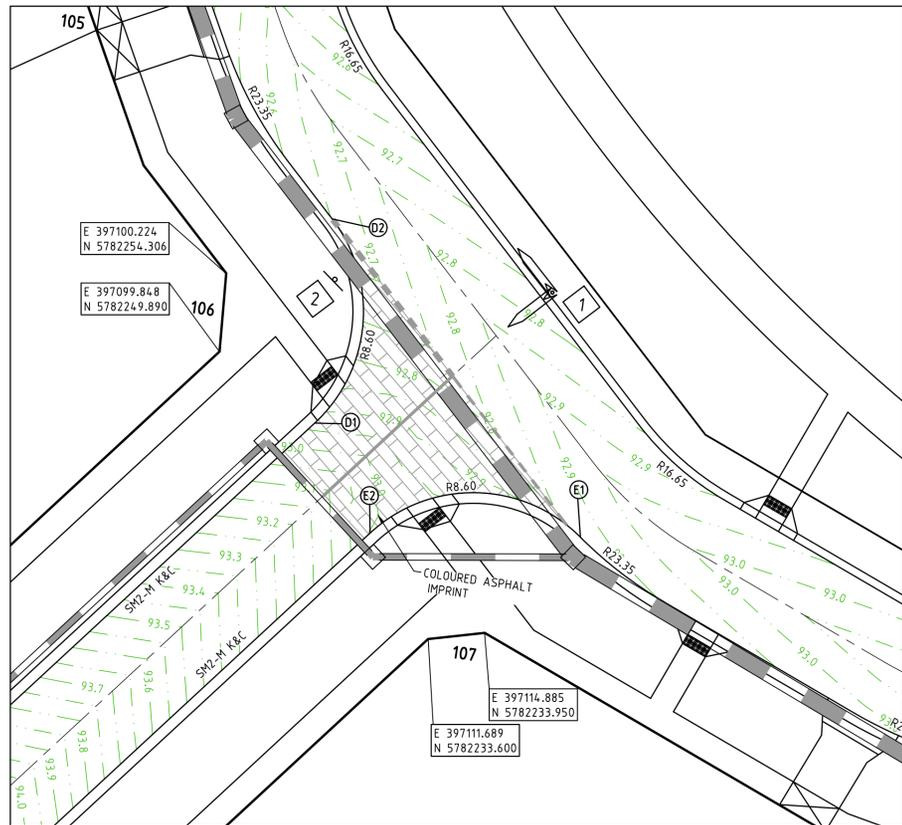
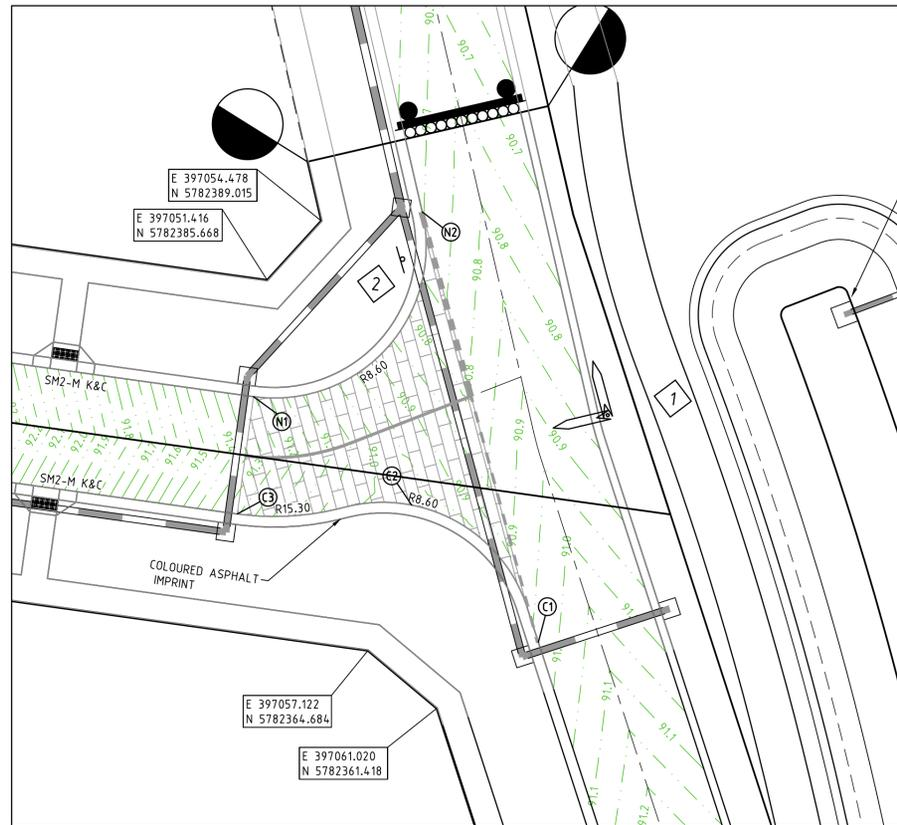
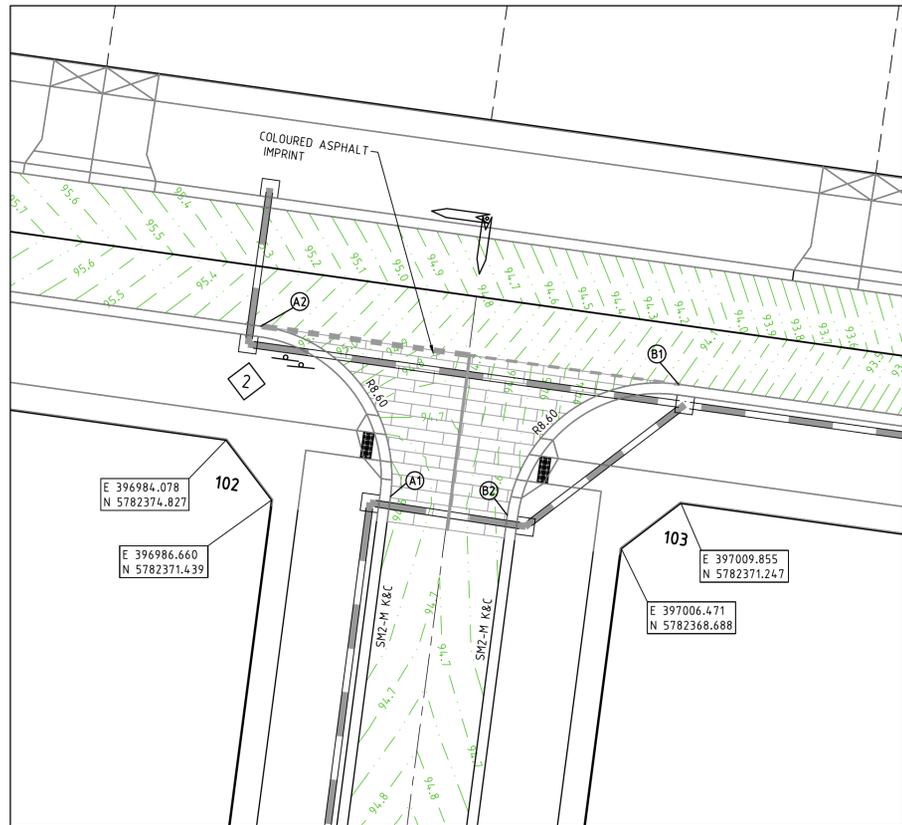
DROUIN GOLF CLUB
Stage 1
Baw Baw Shire Council - PLA0133/18
Roadworks and Drainage
Layout Plan - 2

Drawing No. 1520-01-03
Sheet No. 03 of 50

Rev C

FOR APPROVAL

BAW BAW SHIRE COUNCIL
ACCEPTED
Ref No: ENG0010/20
Acceptance Date: 05/03/2020
Authorised Officer: SM



- NOTES**
- REFER TO SHEET No's 1520-01-09 & 1520-01-10 FOR LIP PROFILES.
 - REFER TO SHEET No's 1520-01-11 - 1520-01-13 FOR SETOUT INFORMATION.
 - 90° BENDS TO HAVE CENTRELINE MARKING WITH RRPMS AT MAX 6m SPACING.

WARNING
BEWARE OF UNDERGROUND SERVICES
 The locations of underground services are approximate only and their exact position should be proven on site.
 No guarantee is given that all existing services are shown. Locate all underground services before commencement of works.
DIAL 1100 BEFORE YOU DIG
 www.1100.com.au

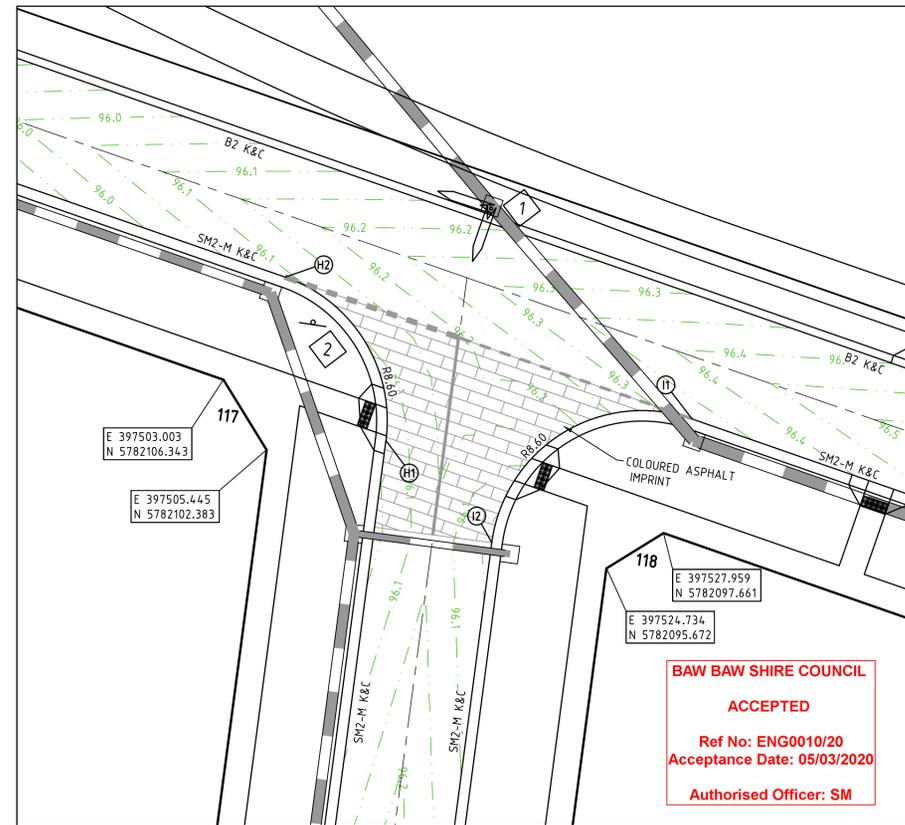
SIGN SCHEDULE

SIGN	REF
	1
STREET SIGN	
	2

R1-2

LEGEND - INTERSECTION PLAN

- STORMWATER DRAIN, PIT & PROPERTY INLET
- SWALE DRAIN
- SEWER & MAINTENANCE STRUCTURES
- HOUSE DRAIN
- TACTILE PAVERS
- EXISTING HOUSE DRAIN
- RETAINING WALL
- PAVEMENT TREATMENT
- CONCRETE EDGE STRIP WITH SUBSOIL DRAIN
- "NO ROAD" SIGN & BARRIER
- LIMIT OF WORKS
- EXISTING TREE TO BE REMOVED
- PERMANENT SURVEY MARK
- TEMPORARY BENCH MARK
- PROPOSED DRIVEWAY



BAW BAW SHIRE COUNCIL
 ACCEPTED
 Ref No: ENG0010/20
 Acceptance Date: 05/03/2020
 Authorised Officer: SM

REVISION	DATE	DES/DFE	APPRO
C	28.02.20	AC	KT
B	18.11.19	AC	KT
A	13.06.19	AC	KT

AMENDED AS PER BAW BAW SHIRE COUNCIL COMMENTS, RECEIVED 26.02.2020
 DRAINAGE AND LOT LAYOUT AMENDED AS PER ELECTRICAL MARK-UPS
 INITIAL ISSUE

Designed
A.Cantwell

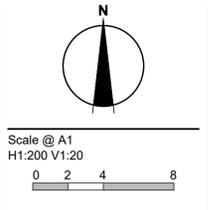
Drawn
A.Cantwell

Checked
M.Warry

Authorised
K.Taylor

Date
January, 2019

Principal
Sowsee Pty Ltd
9 Burke Street
Warragul, VIC, 3820



© Taylor Miller Pty Ltd
 ABN 96 153 508 199

These designs and drawings are the copyright of Taylor Miller Pty Ltd.

The drawing shall not be reproduced or copied, in whole or part, without the written permission of Taylor Miller Pty Ltd.

The contents of this drawing are electronically generated, are confidential and may only be used for the purpose for which they are intended.

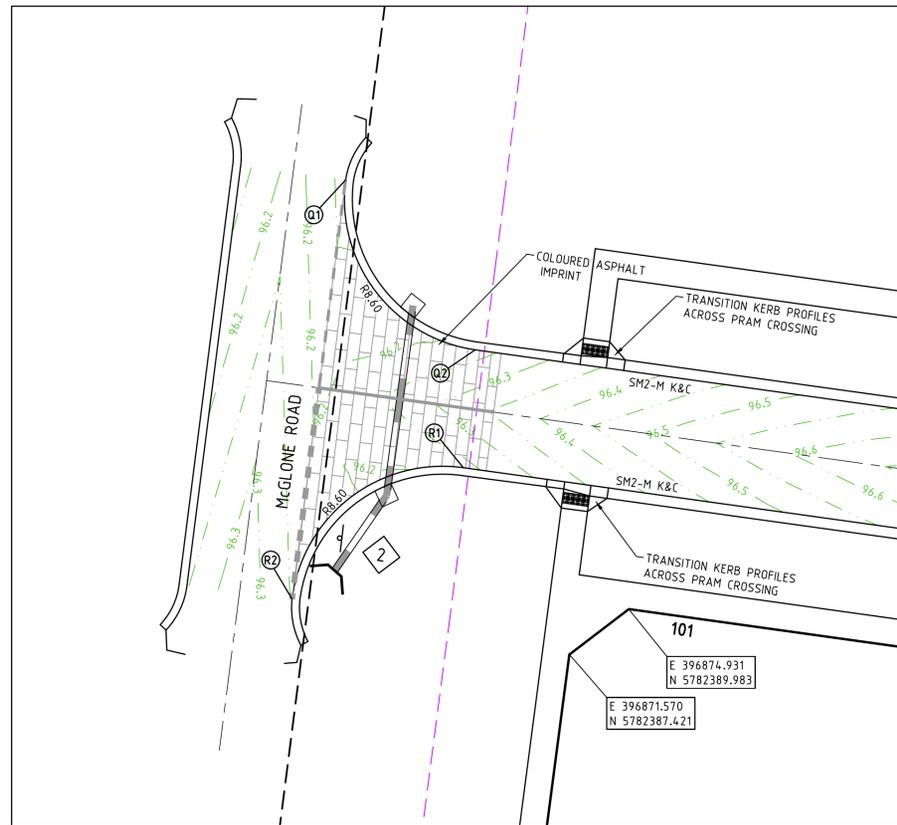
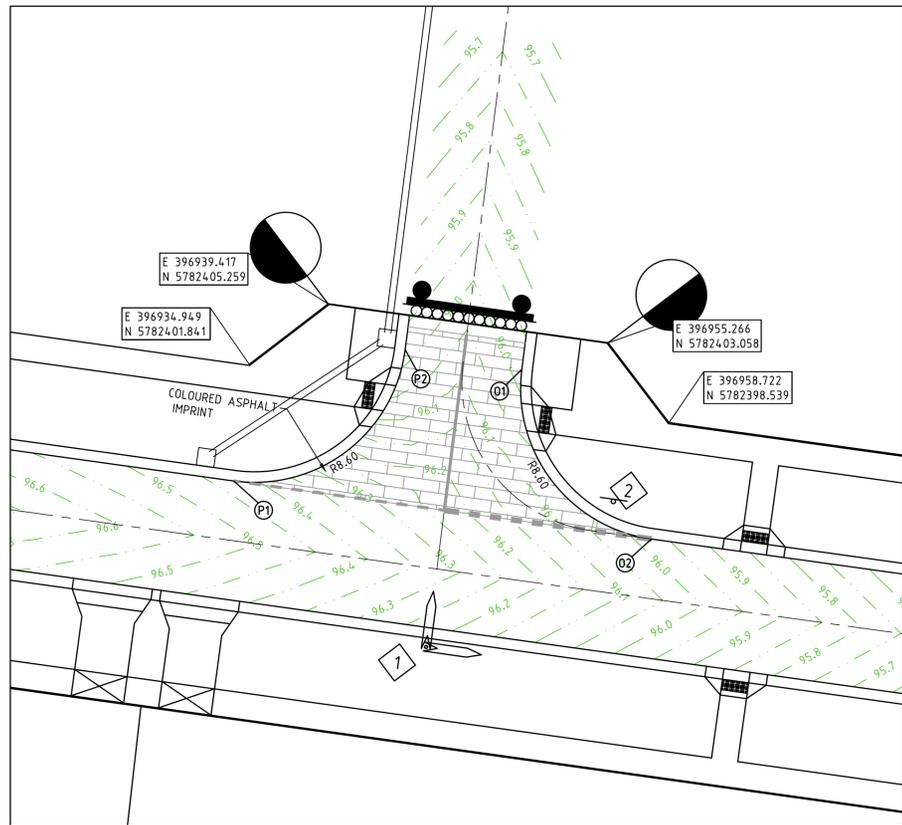
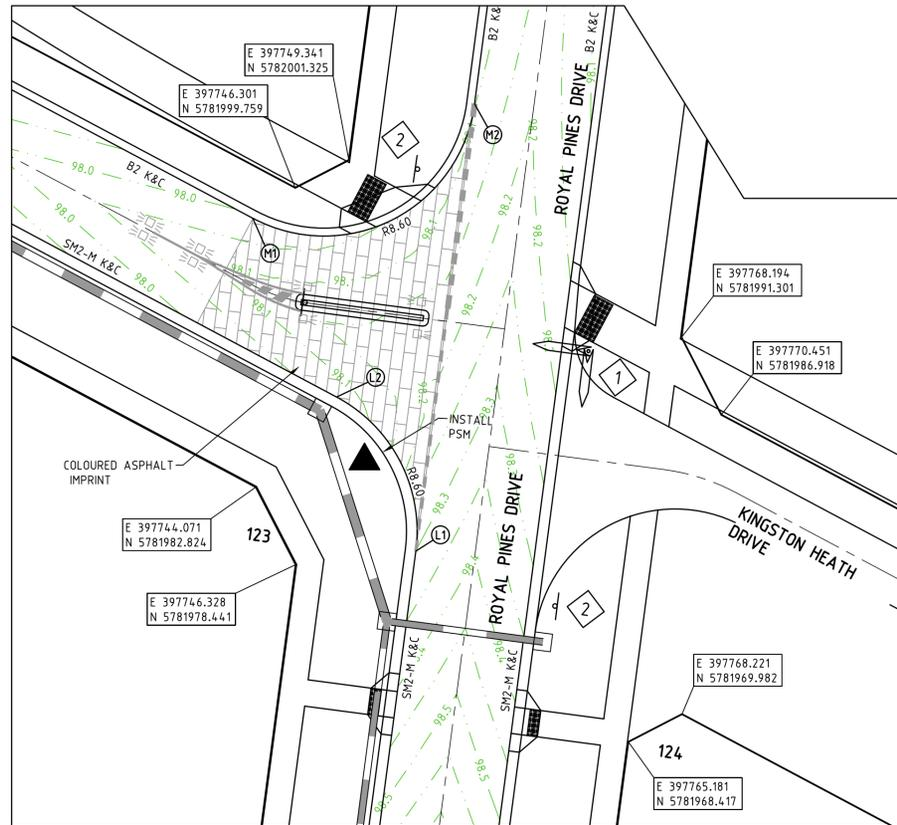
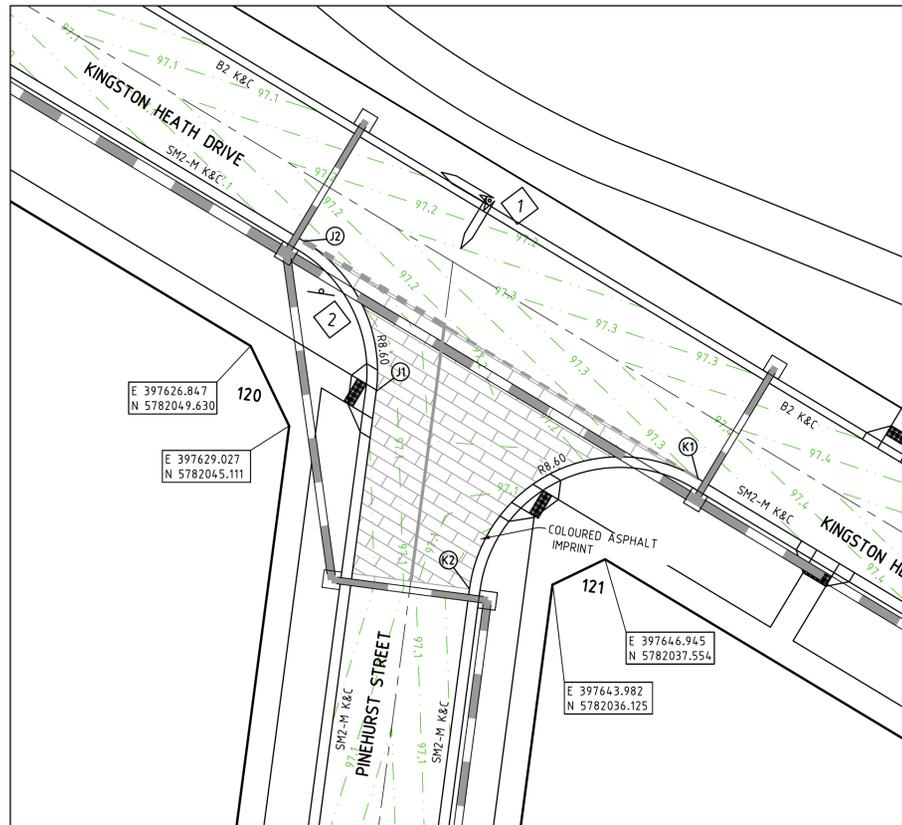
TAYLOR MILLER CONSULTING
 CIVIL ENGINEERING • PROJECT MANAGEMENT

Taylor Miller Pty Ltd
 6/82 Smith Street,
 Warragul, VIC, 3820
 e: info@taylormiller.com.au
 w: www.taylormiller.com.au
 ABN 96 153 508 199

DROUIN GOLF CLUB
 Stage 1
 Baw Baw Shire Council - PLA0133/18
 Roadworks and Drainage
 Intersection Detail Plan - 1

Drawing No. 1520-01-06 Rev C
 Sheet No. 06 of 50

FOR APPROVAL



- NOTES**
- REFER TO SHEET No's 1520-01-09 & 1520-01-10 FOR LIP PROFILES.
 - REFER TO SHEET No's 1520-01-11 - 1520-01-13 FOR SETOUT INFORMATION.
 - 90° BENDS TO HAVE CENTRELINE MARKING WITH RPPM'S AT MAX 6m SPACING.

WARNING
BEWARE OF UNDERGROUND SERVICES
 The locations of underground services are approximate only and their exact position should be proven on site. No guarantee is given that all existing services are shown. Locate all underground services before commencement of works.
DIAL 1100 BEFORE YOU DIG
 www.1100.com.au

SIGN SCHEDULE

SIGN	REF
	1
STREET SIGN	
	2

R1-2

LEGEND - INTERSECTION PLAN

- STORMWATER DRAIN, PIT & PROPERTY INLET
- SWALE DRAIN
- SEWER & MAINTENANCE STRUCTURES
- HOUSE DRAIN
- TACTILE PAVERS
- EXISTING HOUSE DRAIN
- RETAINING WALL
- PAVEMENT TREATMENT
- CONCRETE EDGE STRIP WITH SUBSOIL DRAIN, "NO ROAD" SIGN & BARRIER
- LIMIT OF WORKS
- EXISTING TREE TO BE REMOVED
- PERMANENT SURVEY MARK
- TEMPORARY BENCH MARK
- PROPOSED DRIVEWAY

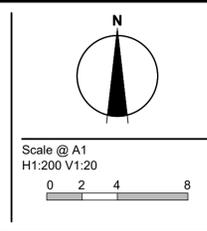
BAW BAW SHIRE COUNCIL
ACCEPTED
 Ref No: ENG0010/20
 Acceptance Date: 05/03/2020
 Authorised Officer: SM

REVISION	DATE	DES/DF	APPD
C	28.02.20	AC	KT
B	18.11.19	AC	KT
A	13.06.19	AC	KT

AMENDED AS PER BAW BAW SHIRE COUNCIL COMMENTS, RECEIVED 26.02.2020
 DRAINAGE AND LOT LAYOUT AMENDED AS PER ELECTRICAL MARK-UPS
 INITIAL ISSUE

Principal
 Sowsee Pty Ltd
 9 Burke Street
 Warragul, VIC, 3820

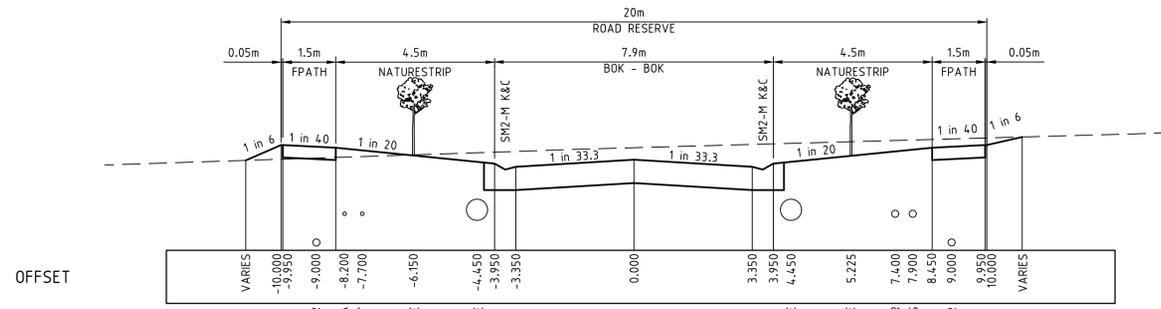
Designed
 A.Cantwell
 Drawn
 A.Cantwell
 Checked
 M.Warry
 Authorised
 K.Taylor
 Date
 January, 2019



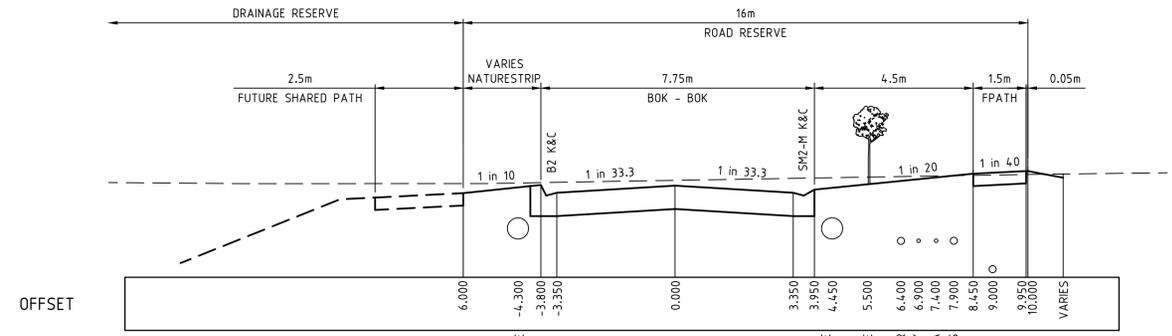
© Taylor Miller Pty Ltd
 ABN 96 153 508 199
 These designs and drawings are the copyright of Taylor Miller Pty Ltd.
 The drawing shall not be reproduced or copied, in whole or part, without the written permission of Taylor Miller Pty Ltd.
 The contents of this drawing are electronically generated, are confidential and may only be used for the purpose for which they are intended.

TAYLOR MILLER CONSULTING
 CIVIL ENGINEERING • PROJECT MANAGEMENT
 Taylor Miller Pty Ltd
 6/82 Smith Street,
 Warragul, VIC, 3820
 e: info@taylormiller.com.au
 w: www.taylormiller.com.au
 ABN 96 153 508 199

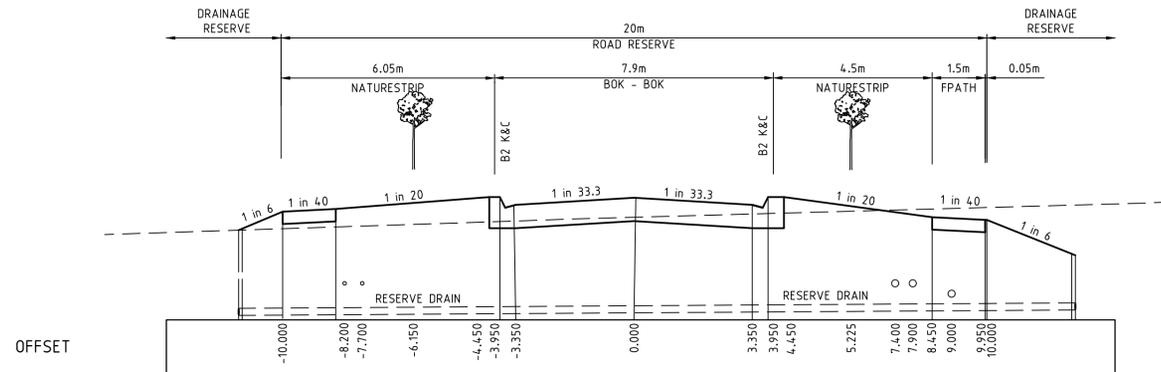
DROUIN GOLF CLUB
 Stage 1
 Baw Baw Shire Council - PLA0133/18
 Roadworks and Drainage
 Intersection Detail Plan - 2
 Drawing No. 1520-01-07 Rev C
 Sheet No. 07 of 50
FOR APPROVAL



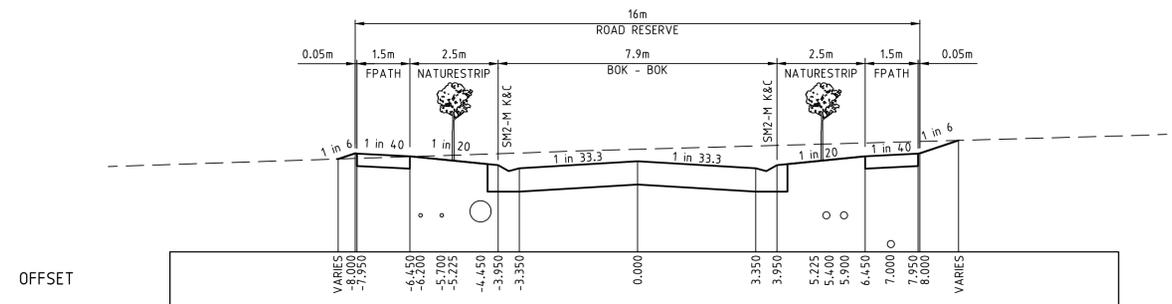
KINGSTON HEATH DRIVE (LOT 101-103)
 OSPREY STREET
 SHOREACRES STREET
 RIVIERA STREET
 AUGUSTA DRIVE
 ROYAL PINES DRIVE (SOUTH OF KINGSTON HEATH DRIVE)



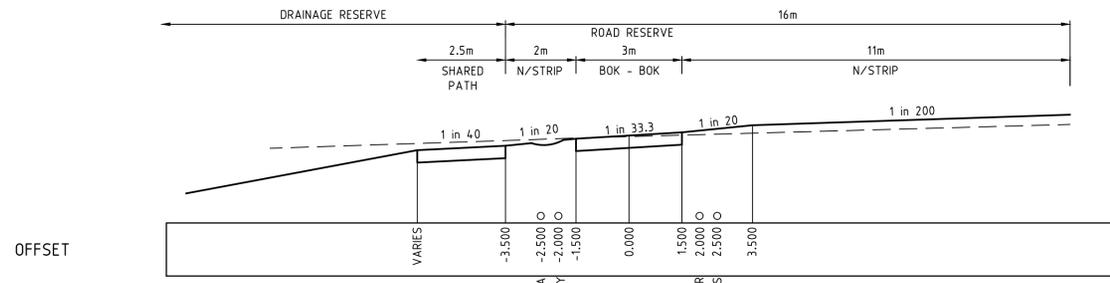
ROAD C



ROAD H
 (NORTH OF ROAD C)



ROAD G



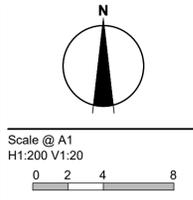
LANEWAY A

BAW BAW SHIRE COUNCIL
 ACCEPTED
 Ref No: ENG0010/20
 Acceptance Date: 05/03/2020
 Authorised Officer: SM

REVISION	DATE	DES/DF	APPD
C	28.02.20	AC	KT
B	18.11.19	AC	KT
A	13.06.19	AC	KT

Principal
 Sowsee Pty Ltd
 9 Burke Street
 Warragul, VIC, 3820

Designed
 A.Cantwell
 Drawn
 A.Cantwell
 Checked
 M.Warry
 Authorised
 K.Taylor
 Date
 January, 2019



© Taylor Miller Pty Ltd
 ABN 96 153 508 199
 These designs and drawings are the copyright of Taylor Miller Pty Ltd.
 The drawing shall not be reproduced or copied, in whole or part, without the written permission of Taylor Miller Pty Ltd.
 The contents of this drawing are electronically generated, are confidential and may only be used for the purpose for which they are intended.

TAYLOR MILLER CONSULTING
 CIVIL ENGINEERING • PROJECT MANAGEMENT
 Taylor Miller Pty Ltd
 6/82 Smith Street,
 Warragul, VIC, 3820
 e: info@taylormiller.com.au
 w: www.taylormiller.com.au
 ABN 96 153 508 199

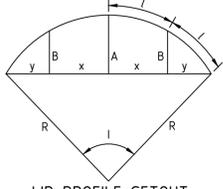
DROUIN GOLF CLUB
 Stage 1
 Baw Baw Shire Council - PLA0133/18
 Roadworks and Drainage
 Typical Cross Sections

Drawing No. 1520-01-08 Rev C
 Sheet No. 08 of 50

FOR APPROVAL

Main drawing content containing design lines, IP details, and coordinate data for KINGSTON HEATH DRIVE (LOT 101-103) and OSPREY STREET DESIGN LINE.

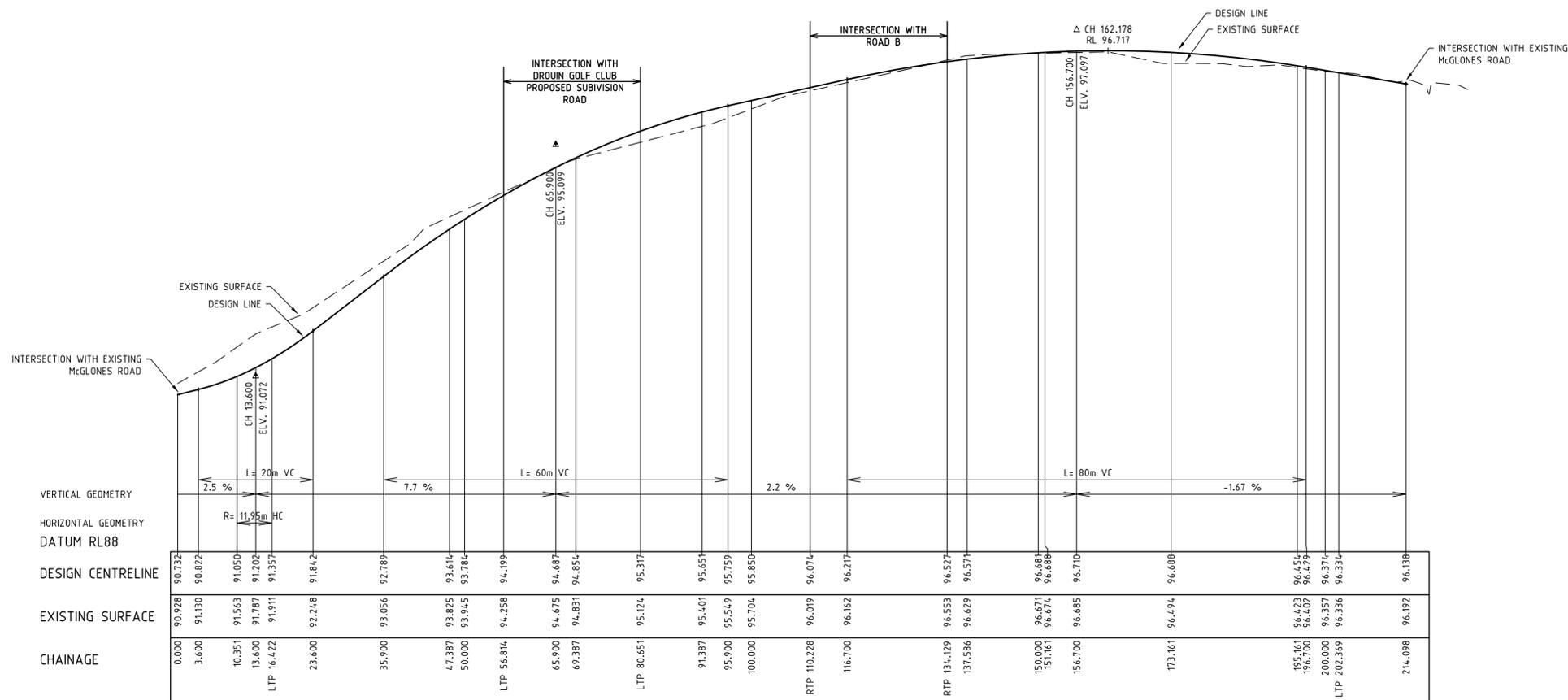
BAW BAW SHIRE COUNCIL
ACCEPTED
Ref No: ENG0010/20
Acceptance Date: 05/03/2020
Authorised Officer: SM



- NOTES
1. SETOUT CO-ORDINATES REFER TO LIP OF KERB/EDGE OF CONCRETE.
2. REFER TO SHEET No's 1520-01-09 & 1520-01-10 FOR LIP PROFILES.

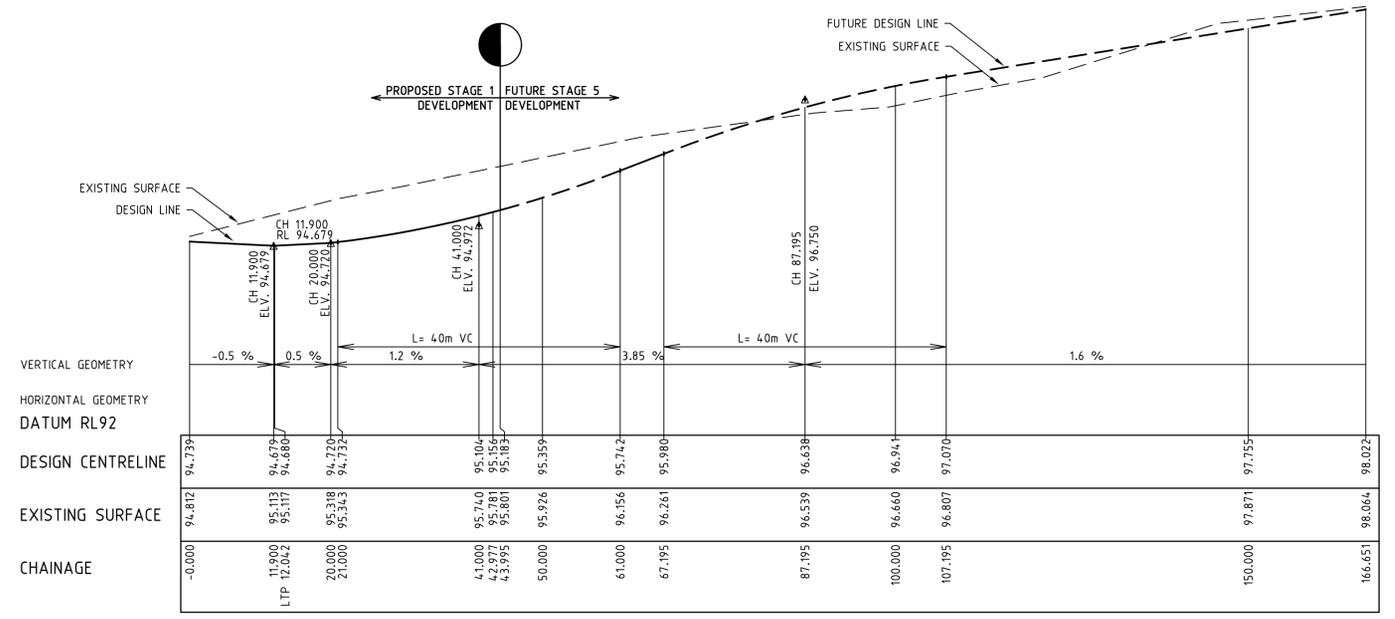
Footer section containing revision table, design information (Designed by A.Cantwell), Taylor Miller Consulting logo, Drouin Golf Club contact details, and a north arrow with scale 1:500.

---	EXISTING SURFACE
---	DESIGN LINE
---	FUTURE DESIGN LINE



KINGSTON HEATH DRIVE (LOT 101-103) LONGITUDINAL SECTION

BAW BAW SHIRE COUNCIL
ACCEPTED
 Ref No: ENG0010/20
 Acceptance Date: 05/03/2020
 Authorised Officer: SM

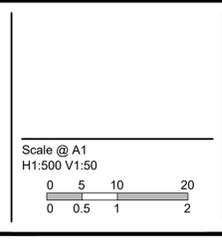


OSPREY STREET LONGITUDINAL SECTION

REVISION	DATE	DES/DF	APPD
C	28.02.20	AC	KT
B	18.11.19	AC	KT
A	13.06.19	AC	KT

Principal
 Sowsee Pty Ltd
 9 Burke Street
 Warragul, VIC, 3820

Designed
 A.Cantwell
 Drawn
 A.Cantwell
 Checked
 M.Warry
 Authorised
 K.Taylor
 Date
 January, 2019

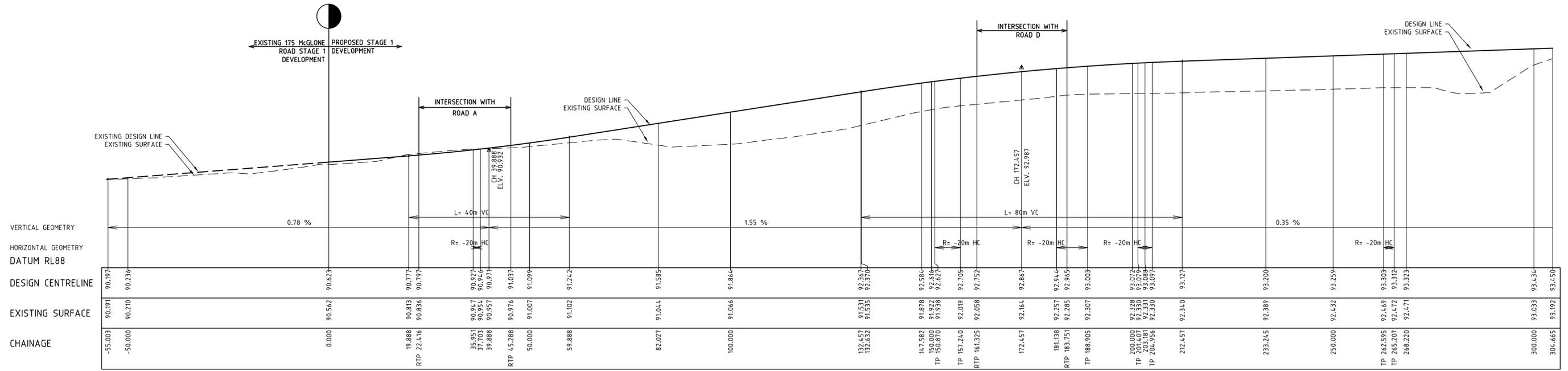


© Taylor Miller Pty Ltd
 ABN 96 153 508 199
 These designs and drawings are the copyright of Taylor Miller Pty Ltd.
 The drawing shall not be reproduced or copied, in whole or part, without the written permission of Taylor Miller Pty Ltd.
 The contents of this drawing are electronically generated, are confidential and may only be used for the purpose for which they are intended.

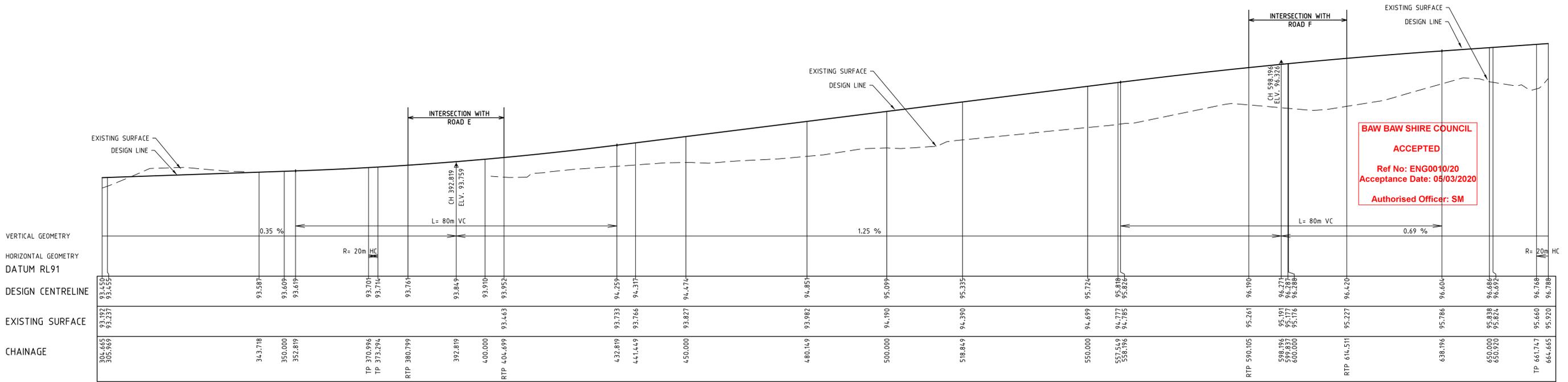
TAYLOR MILLER CONSULTING
 CIVIL ENGINEERING • PROJECT MANAGEMENT
 Taylor Miller Pty Ltd
 6/82 Smith Street,
 Warragul, VIC, 3820
 e: info@taylormiller.com.au
 w: www.taylormiller.com.au
 ABN 96 153 508 199

DROUIN GOLF CLUB
 Stage 1
 Baw Baw Shire Council - PLA0133/18
 Roadworks and Drainage
 Longitudinal Sections - 1
Drawing No. 1520-01-14 **Rev C**
 Sheet No. 14 of 50
FOR APPROVAL

---	EXISTING SURFACE
---	DESIGN LINE
---	FUTURE DESIGN LINE



KINGSTON HEATH DRIVE (LOT 103-123) LONGITUDINAL SECTION



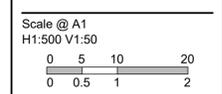
BAW BAW SHIRE COUNCIL
ACCEPTED
 Ref No: ENG0010/20
 Acceptance Date: 05/03/2020
 Authorised Officer: SM

KINGSTON HEATH DRIVE (LOT 103-123) LONGITUDINAL SECTION

REVISION	DATE	DES/DF	APPD
C	28.02.20	AC	KT
B	18.11.19	AC	KT
A	13.06.19	AC	KT

Principal
 Sowsee Pty Ltd
 9 Burke Street
 Warragul, VIC, 3820

Designed
 A.Cantwell
 Drawn
 A.Cantwell
 Checked
 M.Warry
 Authorised
 K.Taylor
 Date
 January, 2019



© Taylor Miller Pty Ltd
 ABN 96 153 508 199
 These designs and drawings are the copyright of Taylor Miller Pty Ltd.
 The drawing shall not be reproduced or copied, in whole or part, without the written permission of Taylor Miller Pty Ltd.
 The contents of this drawing are electronically generated, are confidential and may only be used for the purpose for which they are intended.

TAYLOR MILLER CONSULTING
 CIVIL ENGINEERING • PROJECT MANAGEMENT

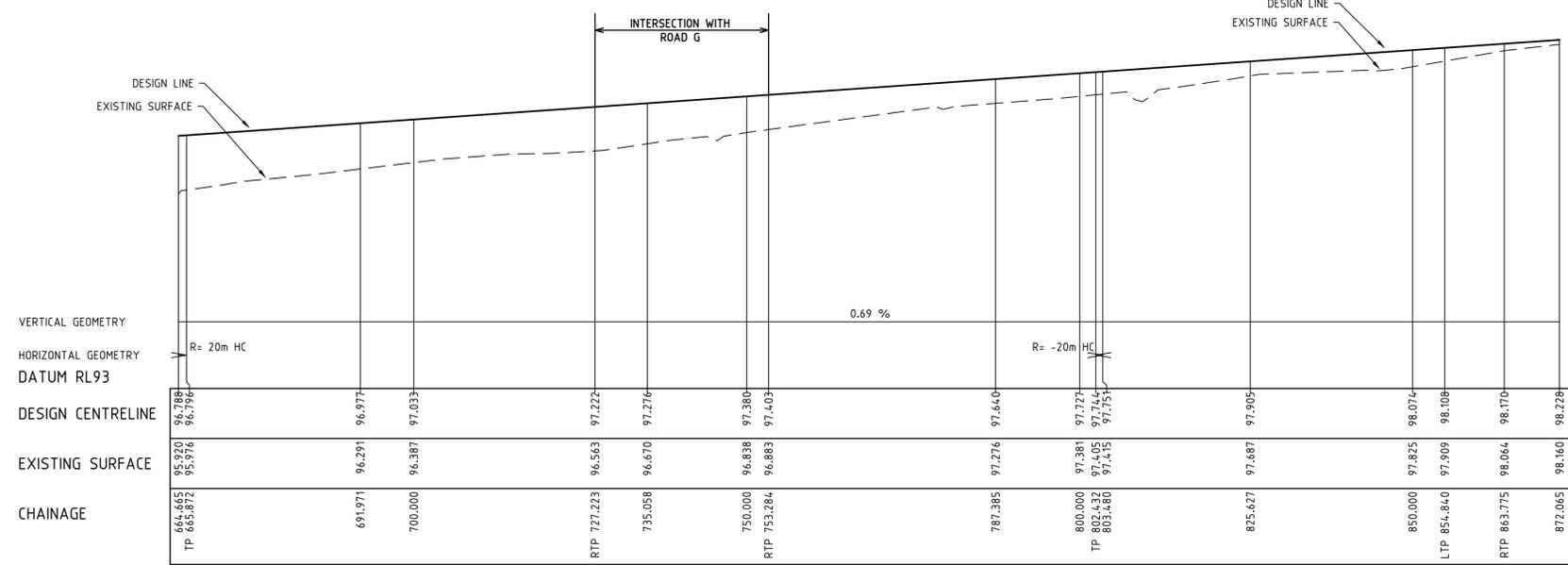
Taylor Miller Pty Ltd
 6/82 Smith Street,
 Warragul, VIC, 3820
 e: info@taylormiller.com.au
 w: www.taylormiller.com.au
 ABN 96 153 508 199

DROUIN GOLF CLUB
 Stage 1
 Baw Baw Shire Council - PLA0133/18
 Roadworks and Drainage
 Longitudinal Sections - 2

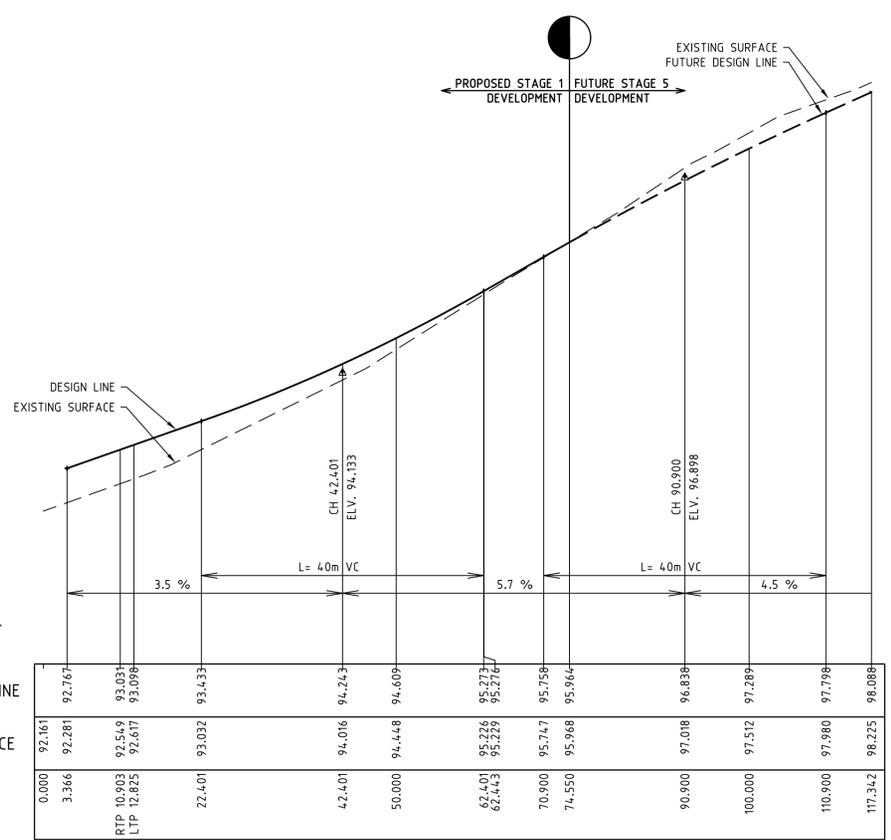
Drawing No. 1520-01-15 Rev C
 Sheet No. 15 of 50

FOR APPROVAL

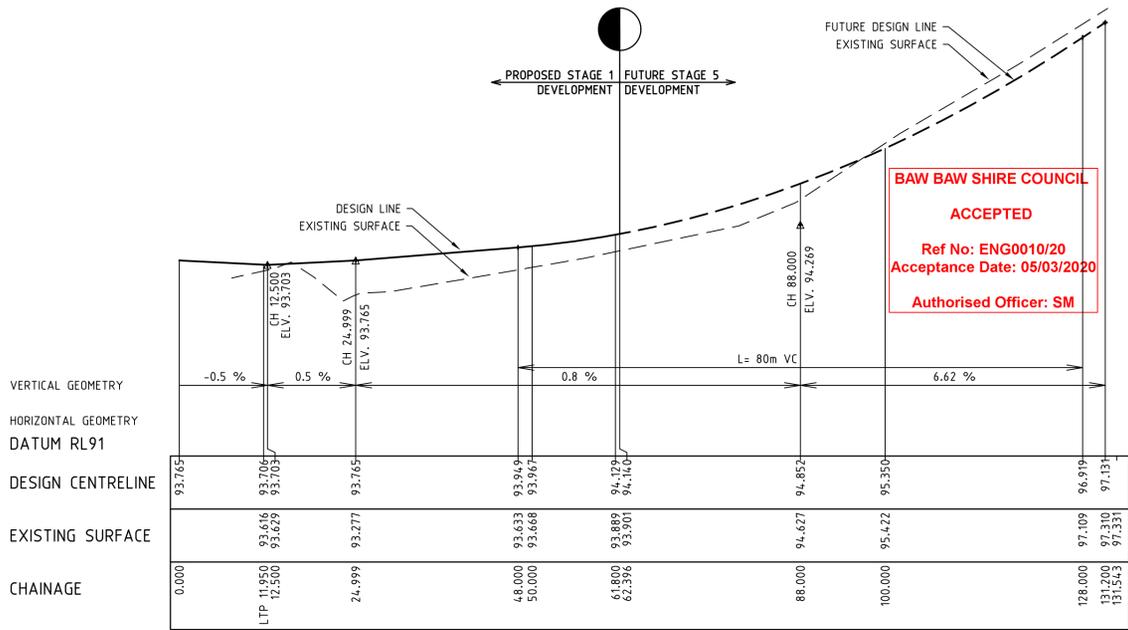
---	EXISTING SURFACE
---	DESIGN LINE
---	FUTURE DESIGN LINE



KINGSTON HEATH DRIVE (LOT 103-123) LONGITUDINAL SECTION



SHOREACRES STREET LONGITUDINAL SECTION



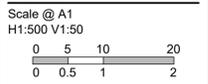
RIVIERA STREET LONGITUDINAL SECTION

BAW BAW SHIRE COUNCIL
ACCEPTED
 Ref No: ENG0010/20
 Acceptance Date: 05/03/2020
 Authorised Officer: SM

REVISION	DATE	DES/DF	APPD
C	28.02.20	AC	KT
B	18.11.19	AC	KT
A	13.06.19	AC	KT

Principal
 Sowsee Pty Ltd
 9 Burke Street
 Warragul, VIC, 3820

Designed
 A.Cantwell
 Drawn
 A.Cantwell
 Checked
 M.Warry
 Authorised
 K.Taylor
 Date
 January, 2019



© Taylor Miller Pty Ltd
 ABN 96 153 508 199
 These designs and drawings are the copyright of Taylor Miller Pty Ltd.
 The drawing shall not be reproduced or copied, in whole or part, without the written permission of Taylor Miller Pty Ltd.
 The contents of this drawing are electronically generated, are confidential and may only be used for the purpose for which they are intended.

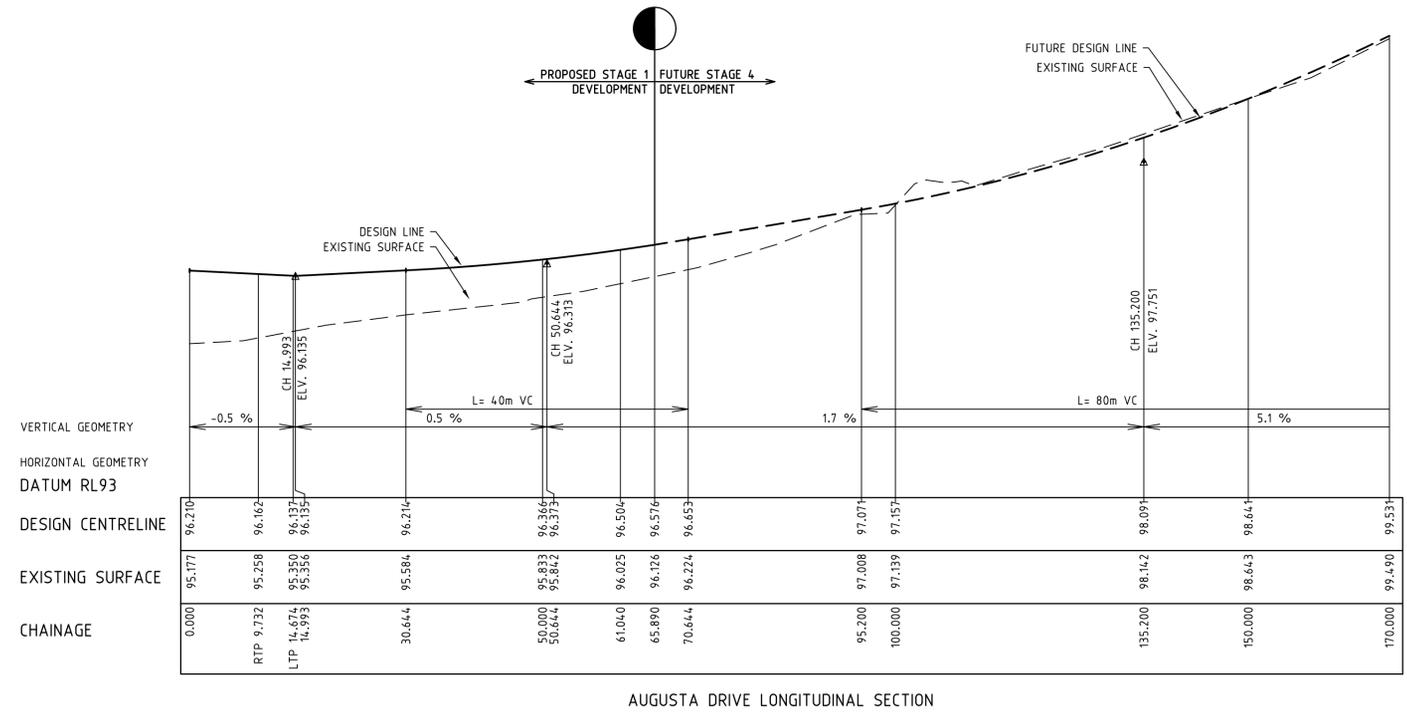
TAYLOR MILLER CONSULTING
 CIVIL ENGINEERING • PROJECT MANAGEMENT
 Taylor Miller Pty Ltd
 6/82 Smith Street,
 Warragul, VIC, 3820
 e: info@taylormiller.com.au
 w: www.taylormiller.com.au
 ABN 96 153 508 199

DROUIN GOLF CLUB
 Stage 1
 Baw Baw Shire Council - PLA0133/18
 Roadworks and Drainage
 Longitudinal Sections - 3

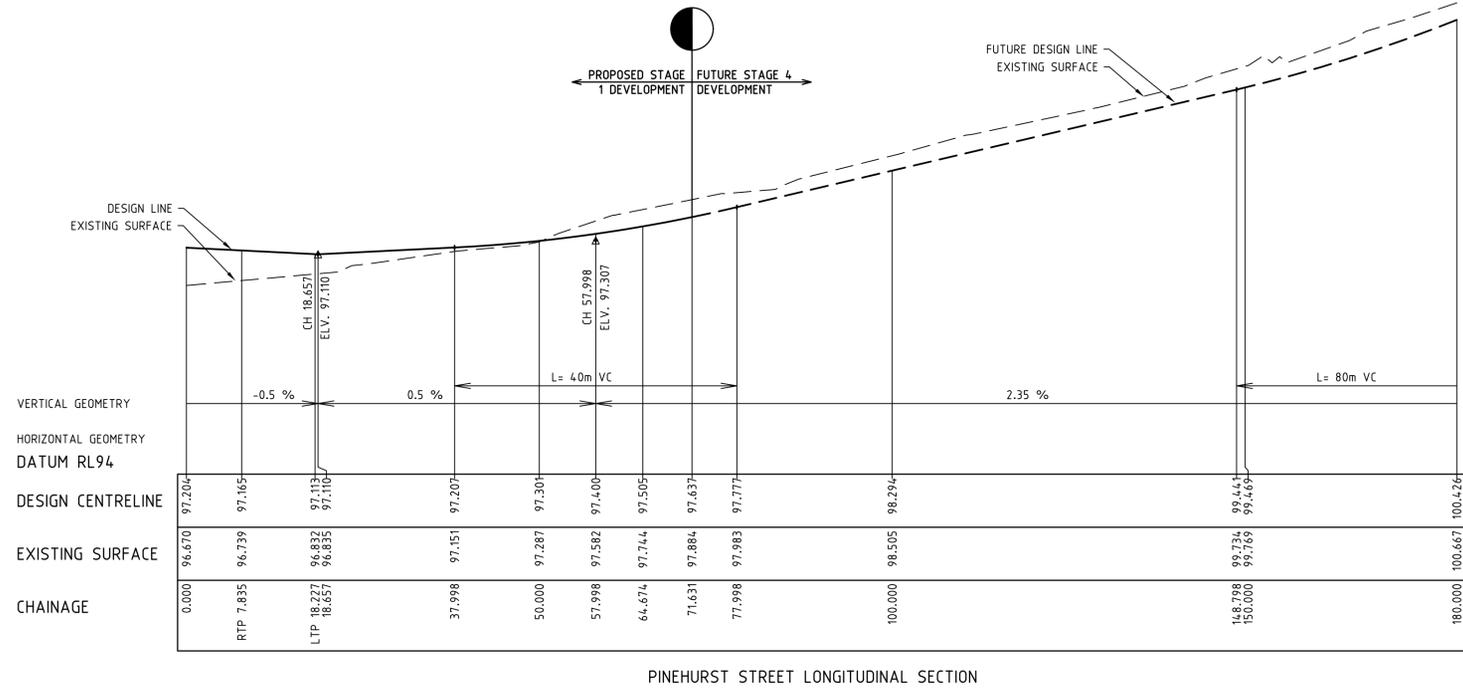
Drawing No. 1520-01-16 Rev C
 Sheet No. 16 of 50

FOR APPROVAL

LEGEND	
	EXISTING SURFACE
	DESIGN LINE
	FUTURE DESIGN LINE



AUGUSTA DRIVE LONGITUDINAL SECTION



PINEHURST STREET LONGITUDINAL SECTION

BAW BAW SHIRE COUNCIL

ACCEPTED

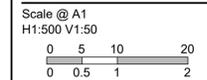
Ref No: ENG0010/20
Acceptance Date: 05/03/2020

Authorised Officer: SM

REVISION	DATE	DES/DF	APPD
A	13.06.19	AC	KT
B	18.11.19	AC	KT
C	28.02.20	AC	KT

Principal
Sowsee Pty Ltd
9 Burke Street
Warragul, VIC, 3820

Designed
A.Cantwell
Drawn
A.Cantwell
Checked
M.Warry
Authorised
K.Taylor
Date
January, 2019



© Taylor Miller Pty Ltd
ABN 96 153 508 199

These designs and drawings are the copyright of Taylor Miller Pty Ltd. The drawing shall not be reproduced or copied, in whole or part, without the written permission of Taylor Miller Pty Ltd. The contents of this drawing are electronically generated, are confidential and may only be used for the purpose for which they are intended.

TAYLOR MILLER CONSULTING
CIVIL ENGINEERING • PROJECT MANAGEMENT

Taylor Miller Pty Ltd
6/82 Smith Street,
Warragul, VIC, 3820
e: info@taylormiller.com.au
w: www.taylormiller.com.au
ABN 96 153 508 199

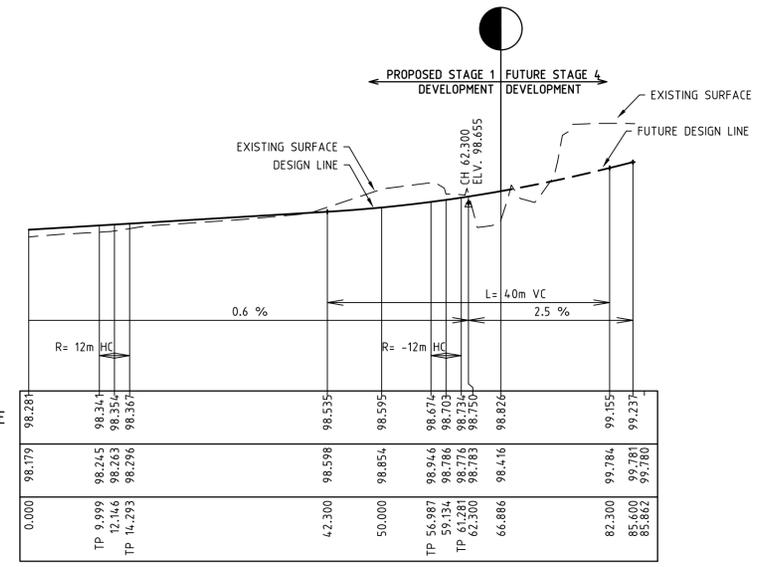
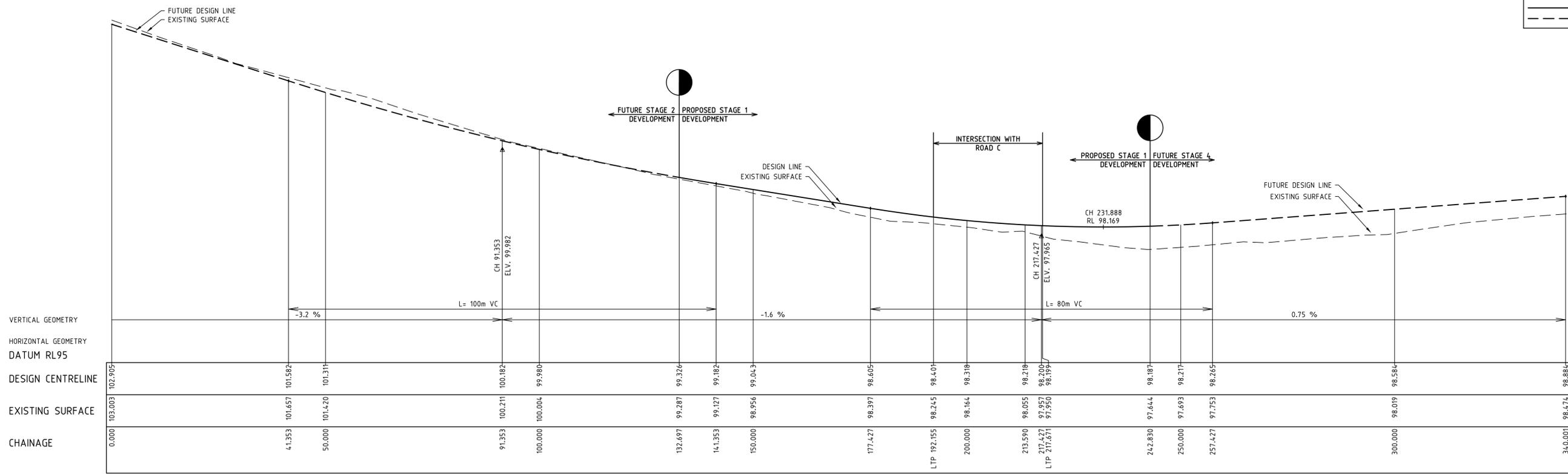
DROUIN GOLF CLUB
Stage 1
Baw Baw Shire Council - PLA0133/18
Roadworks and Drainage
Longitudinal Sections - 4

Drawing No. 1520-01-17
Sheet No. 17 of 50

Rev C

FOR APPROVAL

LEGEND	
(Solid line)	EXISTING SURFACE
(Dashed line)	DESIGN LINE
(Dotted line)	FUTURE DESIGN LINE

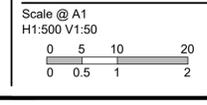


BAW BAW SHIRE COUNCIL
ACCEPTED
 Ref No: ENG0010/20
 Acceptance Date: 05/03/2020
 Authorised Officer: SM

REVISION	DATE	DES/DF	APPD
C	28.02.20	AC	KT
B	18.11.19	AC	KT
A	13.06.19	AC	KT

Principal
 Sowsee Pty Ltd
 9 Burke Street
 Warragul, VIC, 3820

Designed
 A.Cantwell
 Drawn
 A.Cantwell
 Checked
 M.Warry
 Authorised
 K.Taylor
 Date
 January, 2019

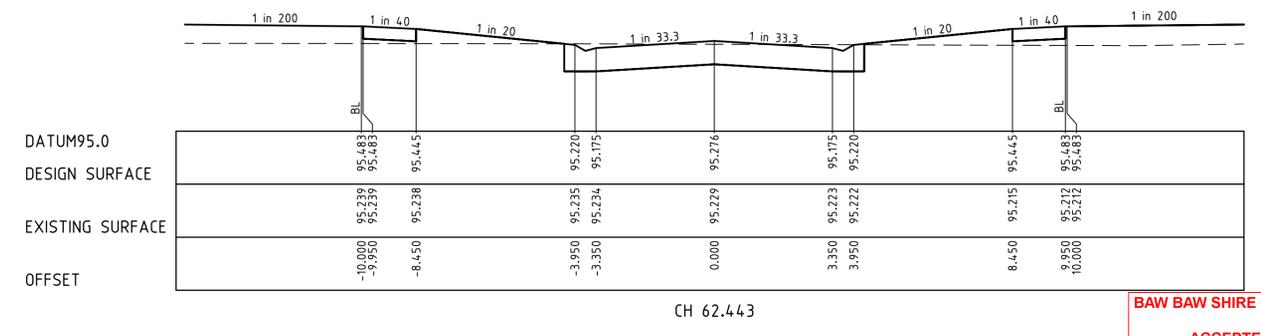
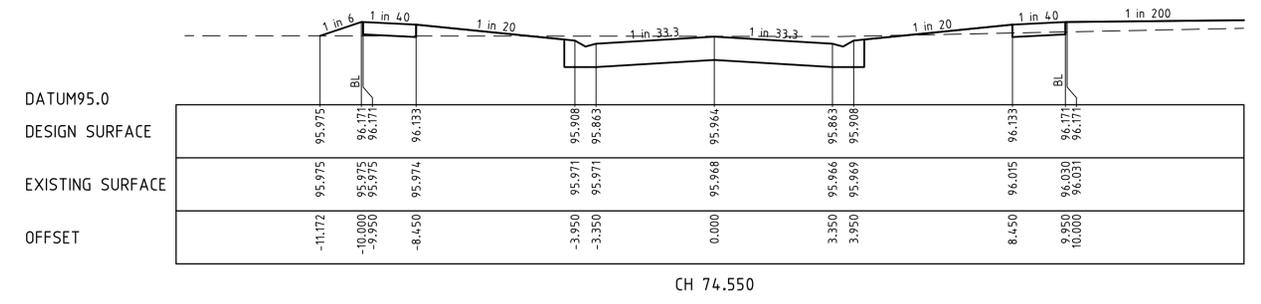
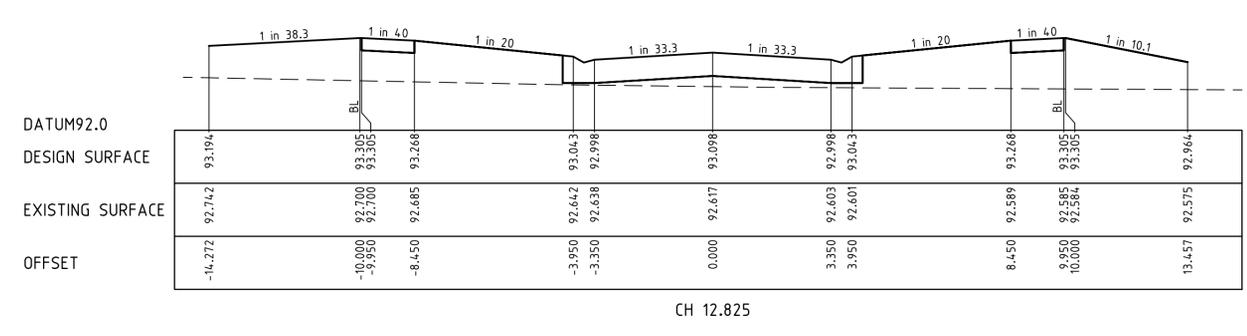
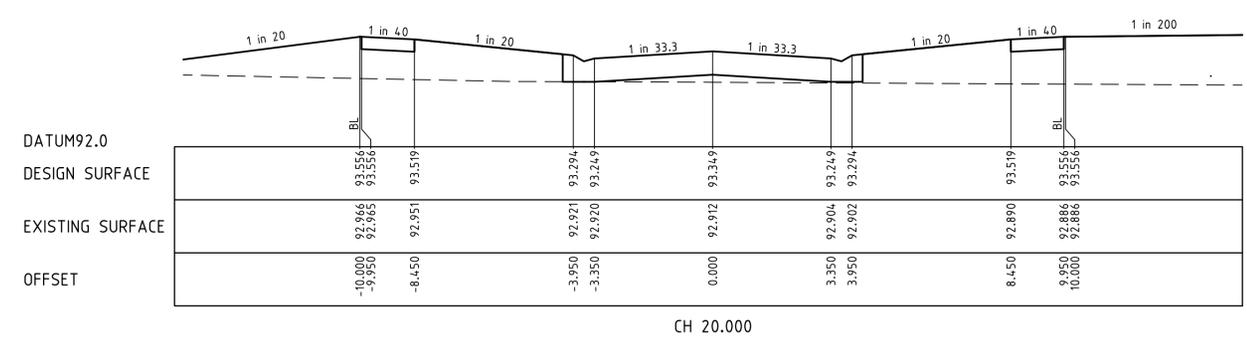
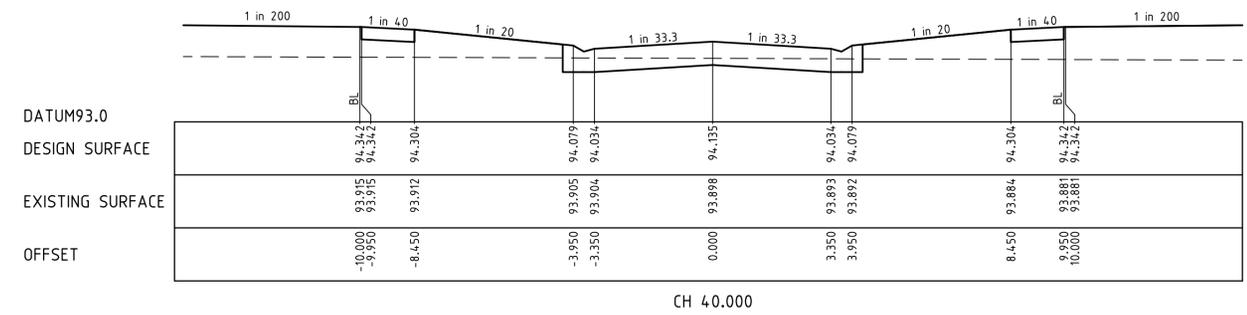
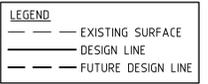


© Taylor Miller Pty Ltd
 ABN 96 153 508 199
 These designs and drawings are the copyright of Taylor Miller Pty Ltd.
 The drawing shall not be reproduced or copied, in whole or part, without the written permission of Taylor Miller Pty Ltd.
 The contents of this drawing are electronically generated, are confidential and may only be used for the purpose for which they are intended.

TAYLOR MILLER CONSULTING
 CIVIL ENGINEERING • PROJECT MANAGEMENT
 Taylor Miller Pty Ltd
 6/82 Smith Street,
 Warragul, VIC, 3820
 e: info@taylormiller.com.au
 w: www.taylormiller.com.au
 ABN 96 153 508 199

DROUIN GOLF CLUB
 Stage 1
 Baw Baw Shire Council - PLA0133/18
 Roadworks and Drainage
 Longitudinal Sections - 5
 Drawing No. 1520-01-18
 Sheet No. 18 of 50
 Rev C
FOR APPROVAL

STRUCTURAL FILL REQUIRED UNDER
PAVEMENT AND FOOTPATHS WHERE
CONSTRUCTED ABOVE EXISTING SURFACE



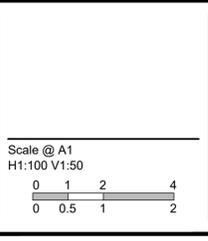
BAW BAW SHIRE COUNCIL
 ACCEPTED
 Ref No: ENG0010/20
 Acceptance Date: 05/03/2020
 Authorised Officer: SM

I:\work\1520 - design\pfd\csl\1520-01.dwg(1520-01-24

REVISION	DATE	DES/DF	APPD
C	28.02.20	AC	KT
B	18.11.19	AC	KT
A	13.06.19	AC	KT

Principal
 Sowsee Pty Ltd
 9 Burke Street
 Warragul, VIC, 3820

Designed
 A.Cantwell
 Drawn
 A.Cantwell
 Checked
 M.Warry
 Authorised
 K.Taylor
 Date
 January, 2019



© Taylor Miller Pty Ltd
 ABN 96 153 508 199
 These designs and drawings are
 the copyright of Taylor Miller Pty
 Ltd.
 The drawing shall not be
 reproduced or copied, in whole or
 part, without the written permission
 of Taylor Miller Pty Ltd.
 The contents of this drawing are
 electronically generated, are
 confidential and may only be used
 for the purpose for which they are
 intended.

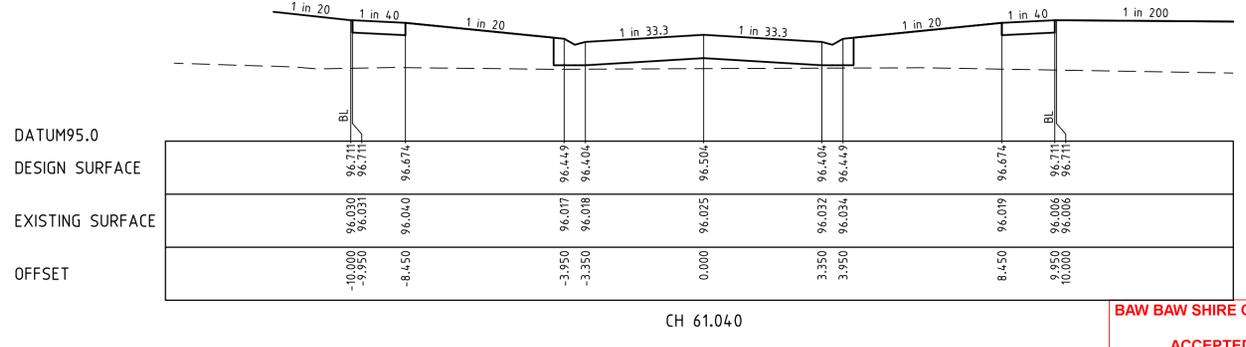
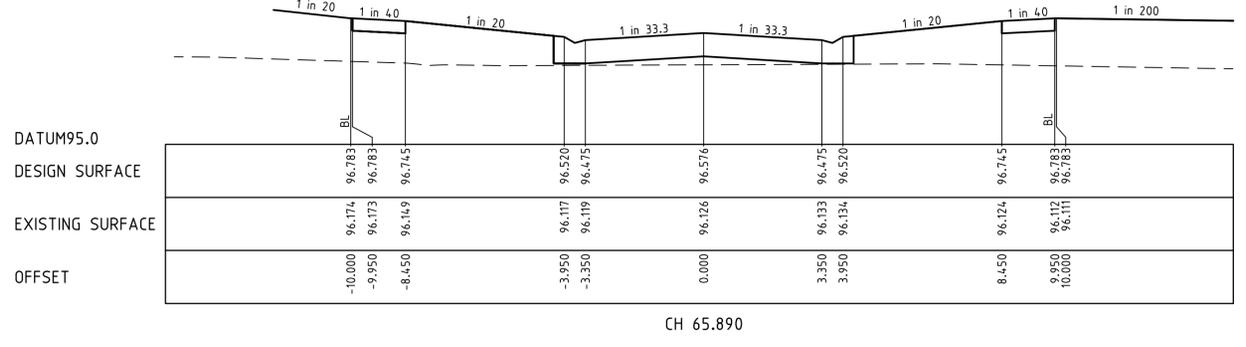
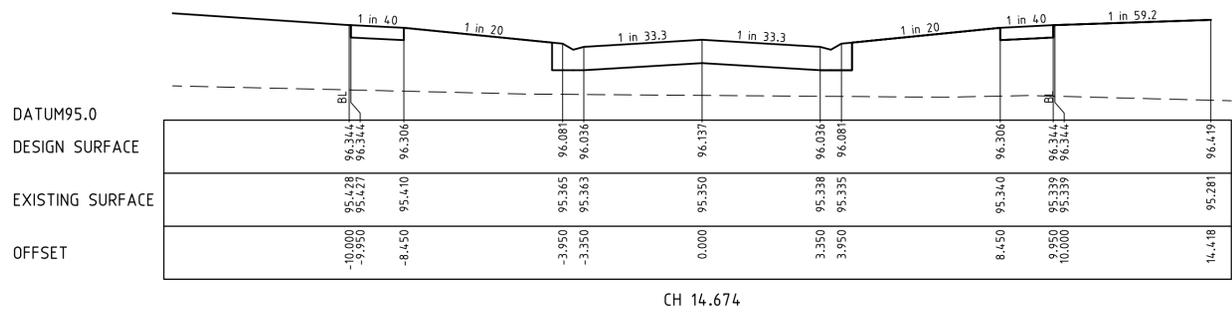
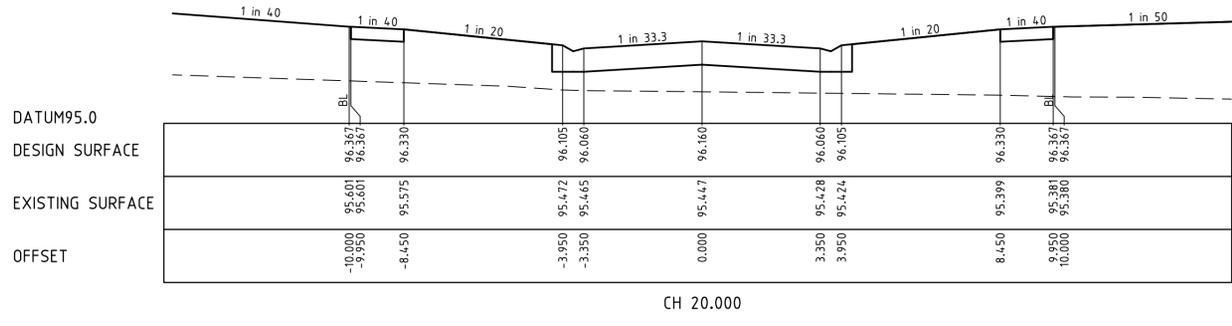
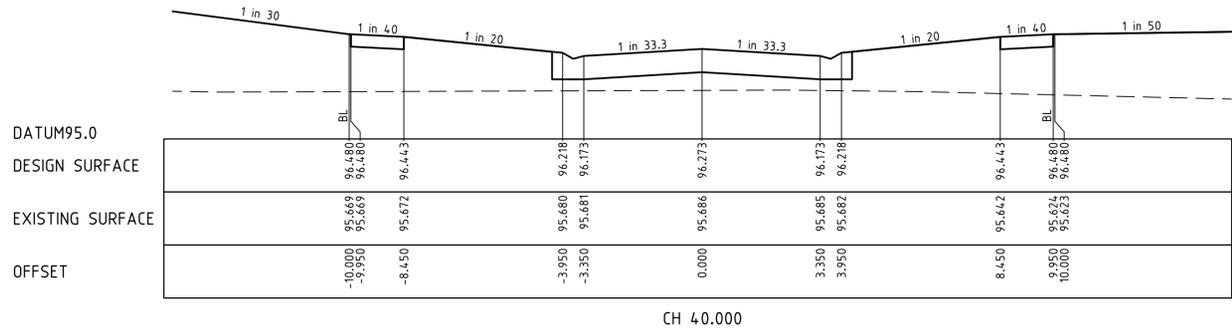
TAYLOR MILLER
CONSULTING
 CIVIL ENGINEERING • PROJECT MANAGEMENT

Taylor Miller Pty Ltd
 6/82 Smith Street,
 Warragul, VIC, 3820
 e: info@taylormiller.com.au
 w: www.taylormiller.com.au
 ABN 96 153 508 199

DROUIN GOLF CLUB
 Stage 1
 Baw Baw Shire Council - PLA0133/18
 Roadworks and Drainage
 Cross Sections - Shoreacres Street
 CH 12.825 - CH 74.550
Drawing No. 1520-01-29 **Rev C**
 Sheet No. 29 of 50
FOR APPROVAL

STRUCTURAL FILL REQUIRED UNDER PAVEMENT AND FOOTPATHS WHERE CONSTRUCTED ABOVE EXISTING SURFACE

---	EXISTING SURFACE
---	DESIGN LINE
---	FUTURE DESIGN LINE



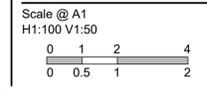
BAW BAW SHIRE COUNCIL
ACCEPTED
Ref No: ENG0010/20
Acceptance Date: 05/03/2020
Authorised Officer: SM

I:\work\1520 - drain\pfd\1520-01\dwg\1520-01-26

REVISION	DATE	DES/DF	APPD
C	28.02.20	AC	KT
B	18.11.19	AC	KT
A	13.06.19	AC	KT

Principal
Sowsee Pty Ltd
9 Burke Street
Warragul, VIC, 3820

Designed
A.Cantwell
Drawn
A.Cantwell
Checked
M.Warry
Authorised
K.Taylor
Date
January, 2019



© Taylor Miller Pty Ltd
ABN 96 153 508 199
These designs and drawings are the copyright of Taylor Miller Pty Ltd.
The drawing shall not be reproduced or copied, in whole or part, without the written permission of Taylor Miller Pty Ltd.
The contents of this drawing are electronically generated, are confidential and may only be used for the purpose for which they are intended.

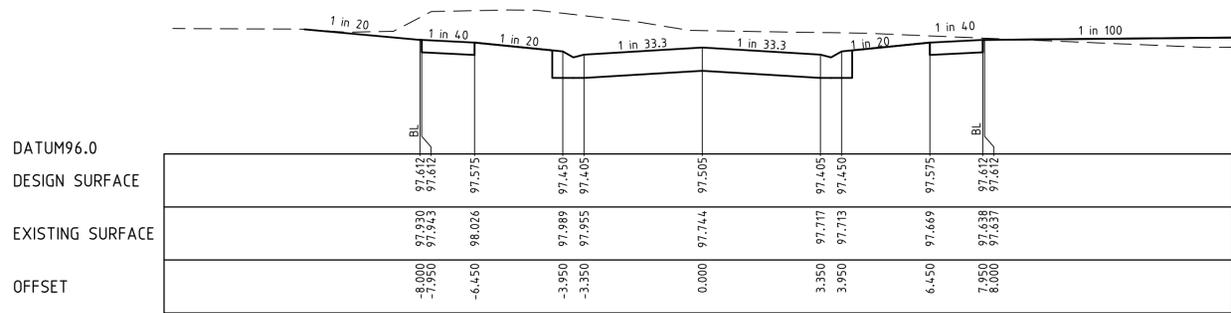
TAYLOR MILLER CONSULTING
CIVIL ENGINEERING • PROJECT MANAGEMENT
Taylor Miller Pty Ltd
6/82 Smith Street,
Warragul, VIC, 3820
e: info@taylormiller.com.au
w: www.taylormiller.com.au
ABN 96 153 508 199

DROUIN GOLF CLUB
Stage 1
Baw Baw Shire Council - PLA0133/18
Roadworks and Drainage
Cross Sections - Augusta Drive
CH 14.674 - CH 65.890
Drawing No. 1520-01-31
Rev C
Sheet No. 31 of 50

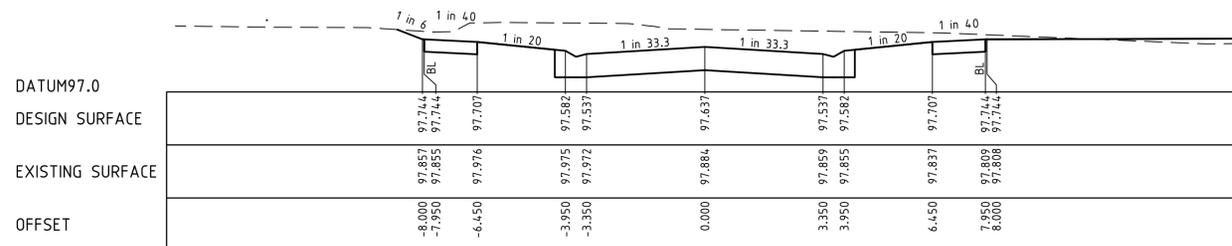
FOR APPROVAL



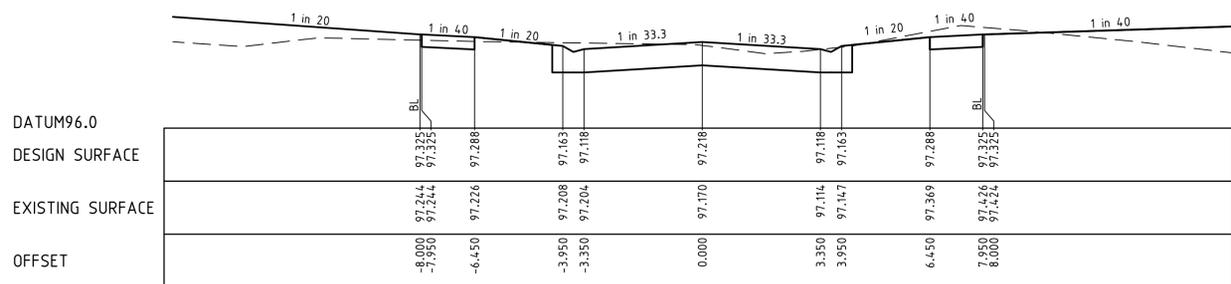
STRUCTURAL FILL REQUIRED UNDER PAVEMENT AND FOOTPATHS WHERE CONSTRUCTED ABOVE EXISTING SURFACE



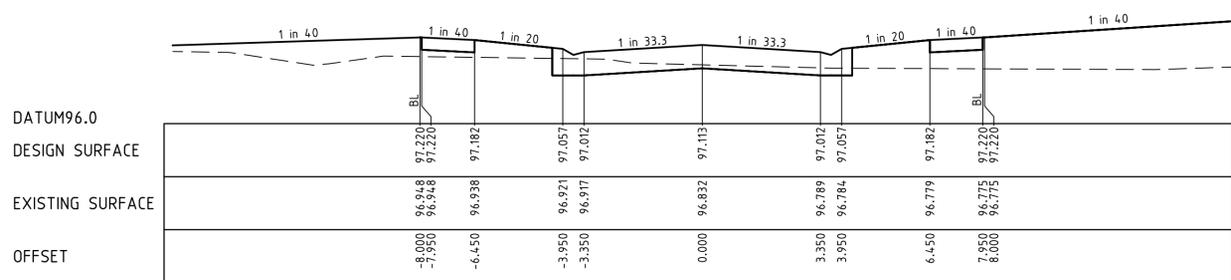
CH 64.674



CH 71.631



CH 40.000



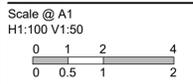
CH 18.227

BAW BAW SHIRE COUNCIL
ACCEPTED
Ref No: ENG0010/20
Acceptance Date: 05/03/2020
Authorised Officer: SM

REVISION	DATE	DES/DFI	APPD
C	28.02.20	AC	KT
B	18.11.19	AC	KT
A	13.06.19	AC	KT

Principal
Sowsee Pty Ltd
9 Burke Street
Warragul, VIC, 3820

Designed
A.Cantwell
Drawn
A.Cantwell
Checked
M.Warry
Authorised
K.Taylor
Date
January, 2019



© Taylor Miller Pty Ltd
ABN 96 153 508 199
These designs and drawings are the copyright of Taylor Miller Pty Ltd.
The drawing shall not be reproduced or copied, in whole or part, without the written permission of Taylor Miller Pty Ltd.
The contents of this drawing are electronically generated, are confidential and may only be used for the purpose for which they are intended.

TAYLOR MILLER CONSULTING
CIVIL ENGINEERING • PROJECT MANAGEMENT

Taylor Miller Pty Ltd
6/82 Smith Street,
Warragul, VIC, 3820
e: info@taylormiller.com.au
w: www.taylormiller.com.au
ABN 96 153 508 199

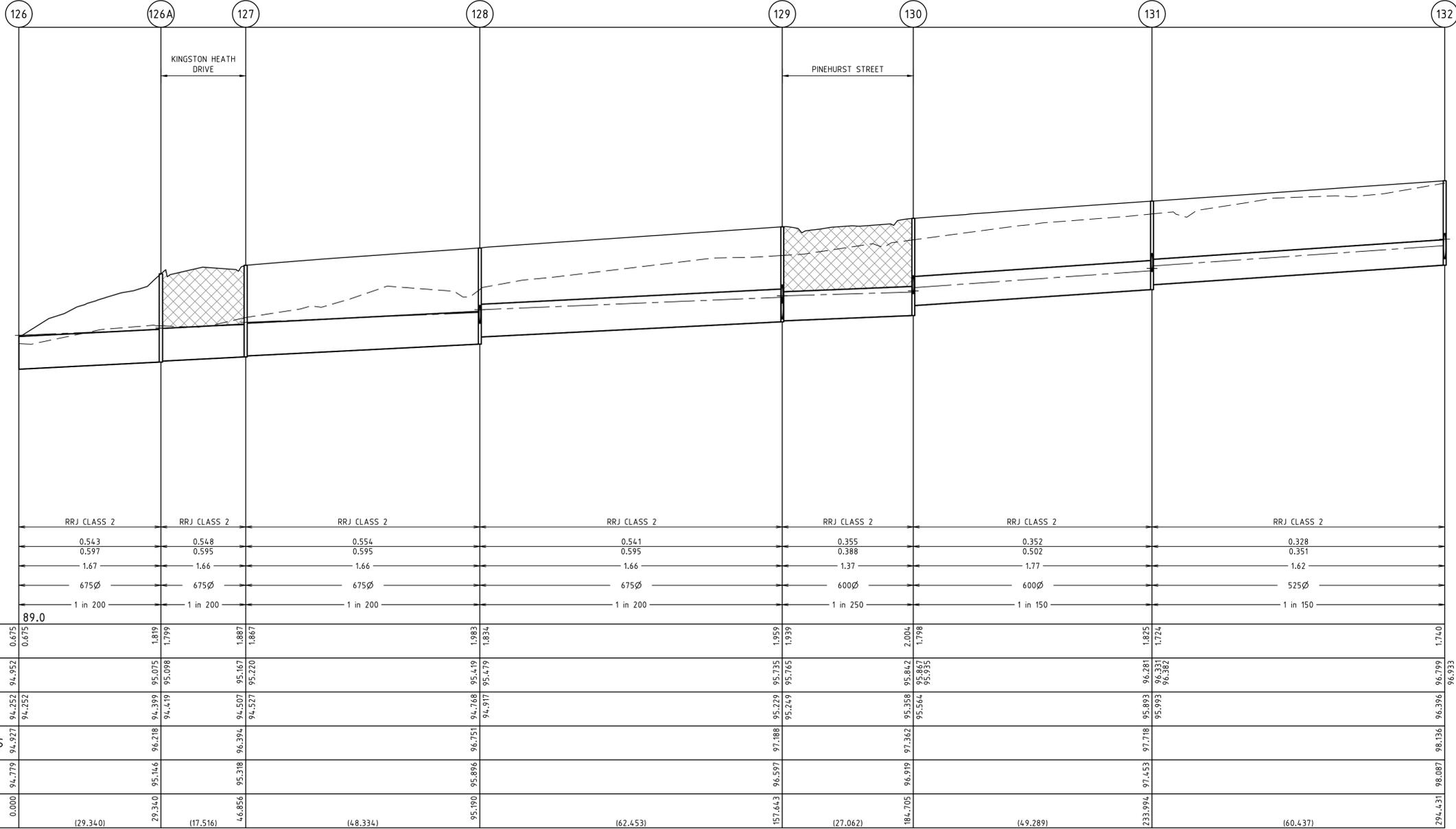
DROUIN GOLF CLUB
Stage 1
Baw Baw Shire Council - PLA0133/18
Roadworks and Drainage
Cross Sections - Pinehurst Street
CH 18.227 - CH 71.631
Drawing No. 1520-01-32

Rev C

Sheet No. 32 of 50

FOR APPROVAL

LEGEND	
	EXISTING SURFACE
	DESIGN SURFACE
	DRAINAGE PIPE/PIT
	EXISTING DRAINAGE PIPE/PIT
	HYDRAULIC GRADE LINE
	CLASS 2 CRB
	CLASS 3 CRB




BAW BAW SHIRE COUNCIL
ACCEPTED
 Ref No: ENG0010/20
 Acceptance Date: 05/03/2020
 Authorised Officer: SM

I:\work\1520 - drouin golf club\1520-01\dwg\1520-01-35

REVISION	DATE	DES/DF	APPD
C	28.02.20	AC	KT
B	18.11.19	AC	KT
A	13.06.19	AC	KT

Principal
 Sowsee Pty Ltd
 9 Burke Street
 Warragul, VIC, 3820

Designed
 A.Cantwell
 Drawn
 A.Cantwell
 Checked
 M.Warry
 Authorised
 K.Taylor
 Date
 January, 2019

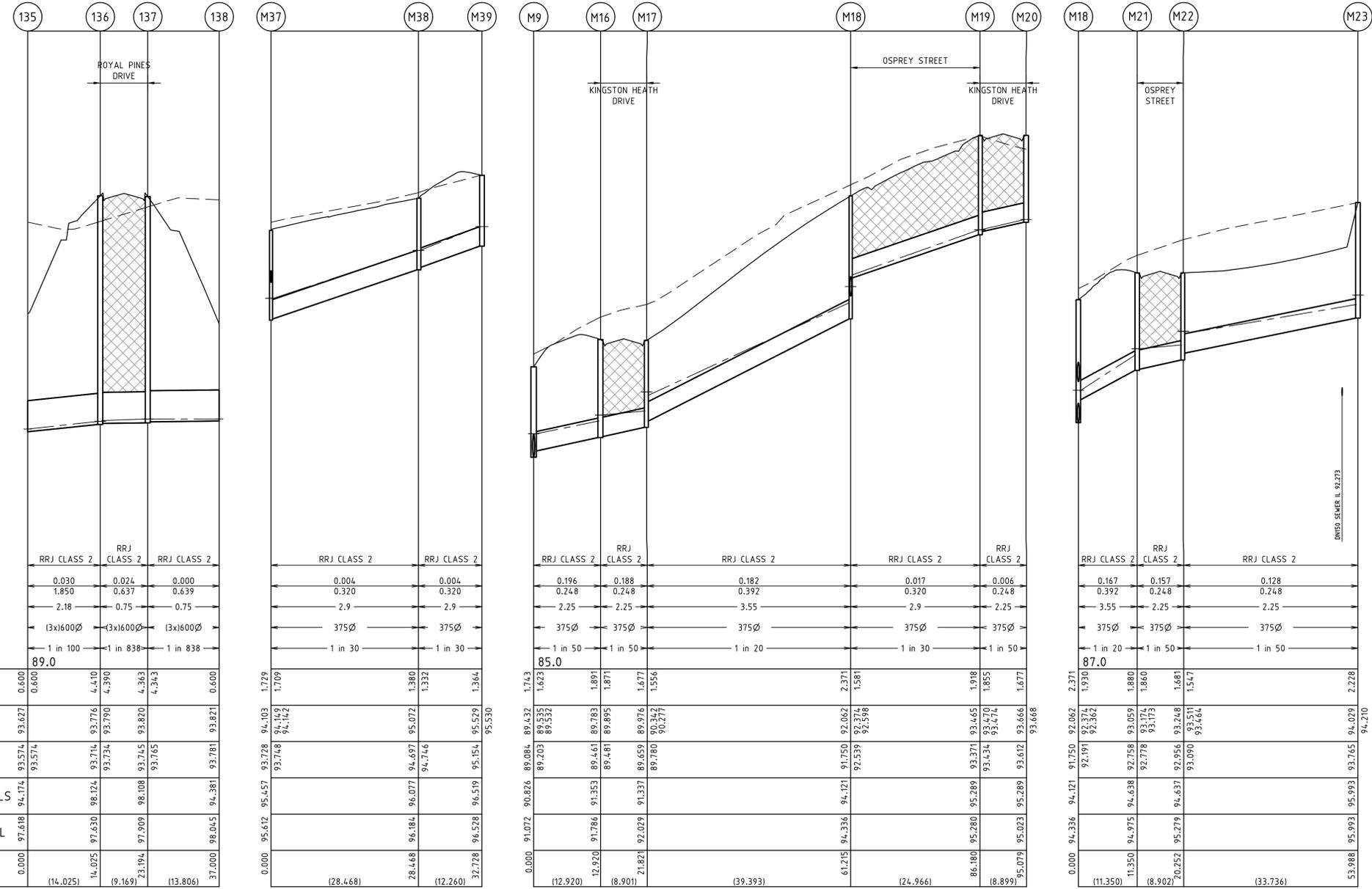


© Taylor Miller Pty Ltd
 ABN 96 153 508 199
 These designs and drawings are the copyright of Taylor Miller Pty Ltd.
 The drawing shall not be reproduced or copied, in whole or part, without the written permission of Taylor Miller Pty Ltd.
 The contents of this drawing are electronically generated, are confidential and may only be used for the purpose for which they are intended.

TAYLOR MILLER CONSULTING
 CIVIL ENGINEERING • PROJECT MANAGEMENT
 Taylor Miller Pty Ltd
 6/82 Smith Street,
 Warragul, VIC, 3820
 e: info@taylormiller.com.au
 w: www.taylormiller.com.au
 ABN 96 153 508 199

DROUIN GOLF CLUB
 Stage 1
 Baw Baw Shire Council - PLA0133/18
 Roadworks and Drainage
 Drainage Longitudinal Sections - 6
 Drawing No. 1520-01-40 Rev C
 Sheet No. 40 of 50
FOR APPROVAL

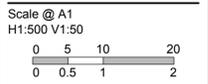
LEGEND	
	EXISTING SURFACE
	DESIGN SURFACE
	DRAINAGE PIPE/PIT
	EXISTING DRAINAGE PIPE/PIT
	HYDRAULIC GRADE LINE
	CLASS 2 CRB
	CLASS 3 CRB



REVISION	DATE	DES/DFT	APPO
C	28.02.20	AC	KT
B	18.11.19	AC	KT
A	13.06.19	AC	KT

Principal
Sowsee Pty Ltd
9 Burke Street
Warragul, VIC, 3820

Designed
A.Cantwell
Drawn
A.Cantwell
Checked
M.Warry
Authorised
K.Taylor
Date
January, 2019



© Taylor Miller Pty Ltd
ABN 96 153 508 199
These designs and drawings are the copyright of Taylor Miller Pty Ltd.
The drawing shall not be reproduced or copied, in whole or part, without the written permission of Taylor Miller Pty Ltd.
The contents of this drawing are electronically generated, are confidential and may only be used for the purpose for which they are intended.

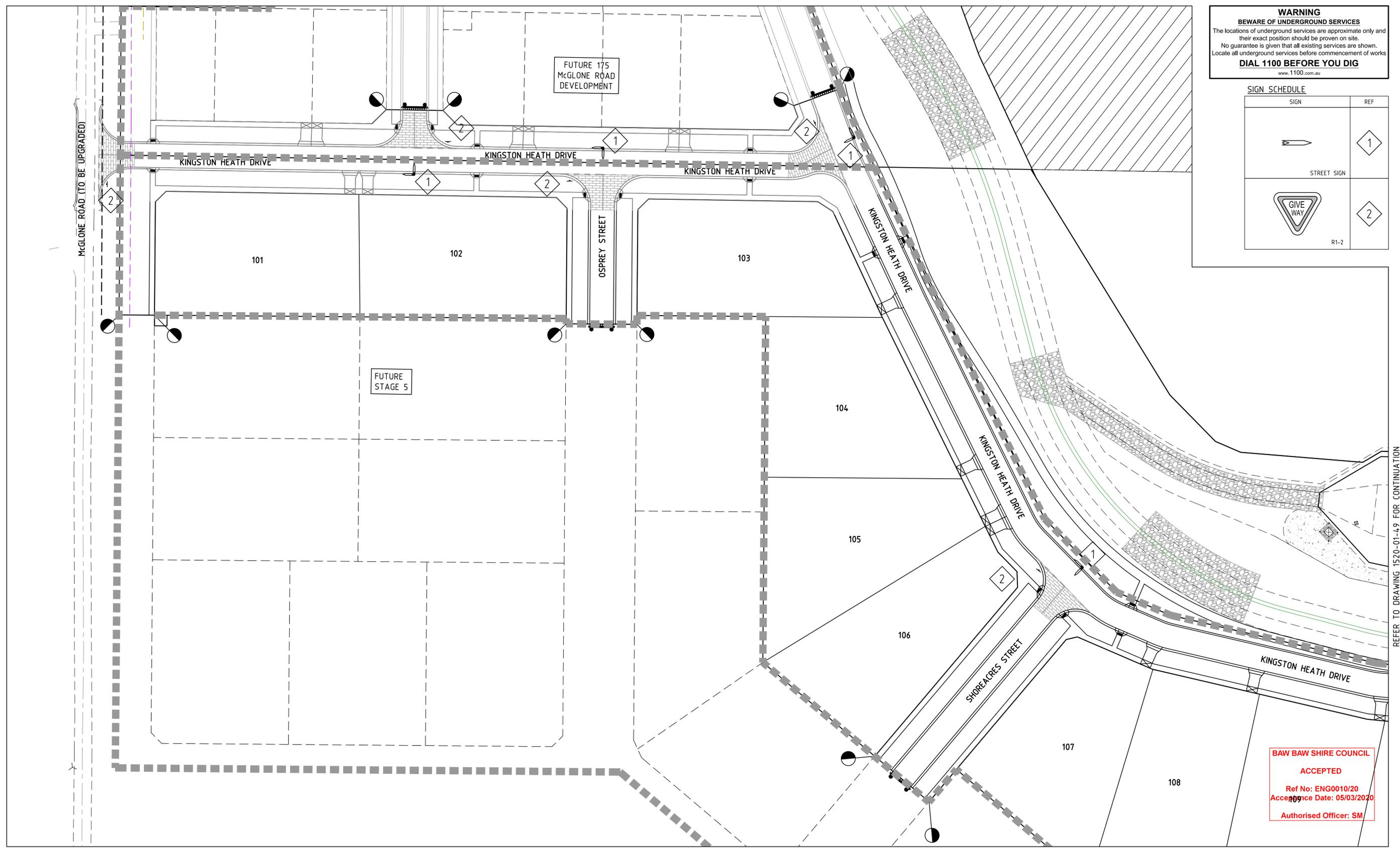
TAYLOR MILLER CONSULTING
CIVIL ENGINEERING • PROJECT MANAGEMENT
Taylor Miller Pty Ltd
6/82 Smith Street,
Warragul, VIC, 3820
e: info@taylormiller.com.au
w: www.taylormiller.com.au
ABN 96 153 508 199

DROUIN GOLF CLUB
Stage 1
Baw Baw Shire Council - PLA0133/18
Roadworks and Drainage
Drainage Longitudinal Sections - 7
Drawing No. 1520-01-41 Rev C
Sheet No. 41 of 50
FOR APPROVAL

BAW BAW SHIRE COUNCIL
ACCEPTED
Ref No: ENG0010/20
Acceptance Date: 05/03/2020
Authorised Officer: SM

WARNING
BEWARE OF UNDERGROUND SERVICES
 The locations of underground services are approximate only and their exact position should be proven on site.
 No guarantee is given that all existing services are shown.
 Locate all underground services before commencement of works
DIAL 1100 BEFORE YOU DIG
 www.1100.com.au

SIGN SCHEDULE	
SIGN	REF
	1
STREET SIGN	
	2
R1-2	



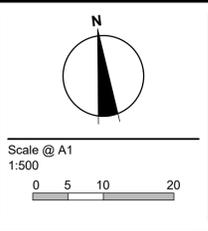
REFER TO DRAWING 1520-01-49 FOR CONTINUATION

BAW BAW SHIRE COUNCIL
 ACCEPTED
 Ref No: ENG0010/20
 Acceptance Date: 05/03/2020
 Authorised Officer: SM

REVISION	DATE	DES/DFE	APPD
C	28.02.20	AC	KT
B	18.11.19	AC	KT
A	13.06.19	AC	KT

Principal
 Sowsee Pty Ltd
 9 Burke Street
 Warragul, VIC, 3820

Designed
 A.Cantwell
 Drawn
 A.Cantwell
 Checked
 M.Warry
 Authorised
 K.Taylor
 Date
 January, 2019



© Taylor Miller Pty Ltd
 ABN 96 153 508 199
 These designs and drawings are the copyright of Taylor Miller Pty Ltd.
 The drawing shall not be reproduced or copied, in whole or part, without the written permission of Taylor Miller Pty Ltd.
 The contents of this drawing are electronically generated, are confidential and may only be used for the purpose for which they are intended.

TAYLOR MILLER CONSULTING
 CIVIL ENGINEERING • PROJECT MANAGEMENT
 Taylor Miller Pty Ltd
 6/82 Smith Street
 Warragul, VIC, 3820
 e: info@taylormiller.com.au
 w: www.taylormiller.com.au
 ABN 96 153 508 199

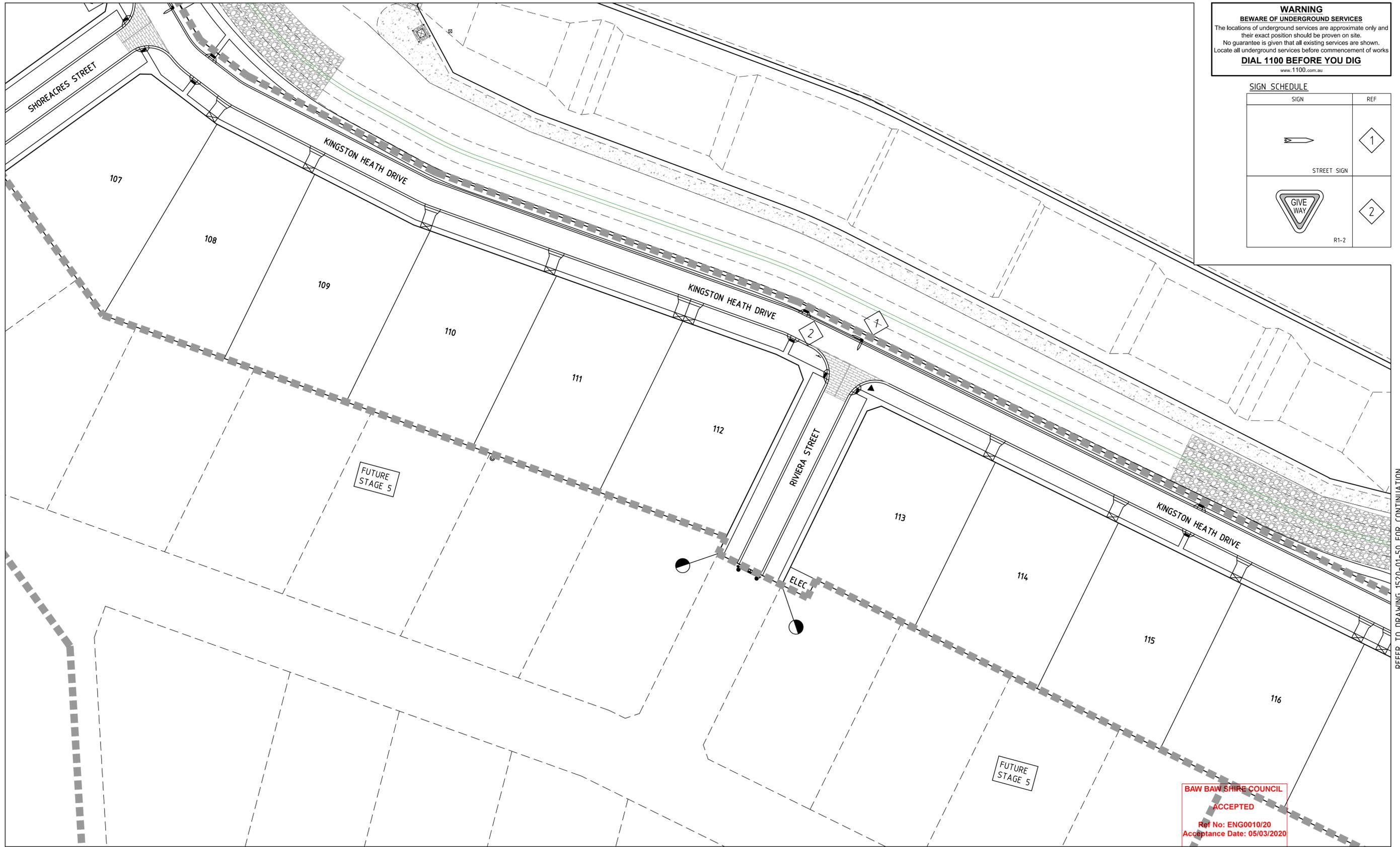
DROUIN GOLF CLUB
 Stage 1
 Baw Baw Shire Council - PLA0133/18
 Roadworks and Drainage
 Signage & Linemarking Plan - 1
Drawing No. 1520-01-48 **Rev C**
 Sheet No. 48 of 50
FOR APPROVAL

REFER TO DRAWING 1520-01-48 FOR CONTINUATION

REFER TO DRAWING 1520-01-50 FOR CONTINUATION

WARNING
BEWARE OF UNDERGROUND SERVICES
 The locations of underground services are approximate only and their exact position should be proven on site.
 No guarantee is given that all existing services are shown.
 Locate all underground services before commencement of works.
DIAL 1100 BEFORE YOU DIG
 www.1100.com.au

SIGN SCHEDULE	
SIGN	REF
	1
STREET SIGN	
	2
R1-2	

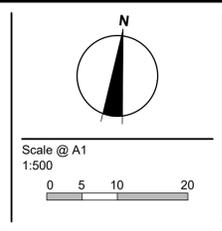


BAW BAW SHIRE COUNCIL
ACCEPTED
 Ref No: ENG0010/20
 Acceptance Date: 05/03/2020
 Authorised Officer: SM

REVISION	DATE	DES/DF	APPD
C	28.02.20	AC	KT
B	18.11.19	AC	KT
A	13.06.19	AC	KT

Principal
 Sowsee Pty Ltd
 9 Burke Street
 Warragul, VIC, 3820

Designed
 A.Cantwell
 Drawn
 A.Cantwell
 Checked
 M.Warry
 Authorised
 K.Taylor
 Date
 January, 2019



© Taylor Miller Pty Ltd
 ABN 96 153 508 199
 These designs and drawings are the copyright of Taylor Miller Pty Ltd.
 The drawing shall not be reproduced or copied, in whole or part, without the written permission of Taylor Miller Pty Ltd.
 The contents of this drawing are electronically generated, are confidential and may only be used for the purpose for which they are intended.

TAYLOR MILLER CONSULTING
 CIVIL ENGINEERING • PROJECT MANAGEMENT
 Taylor Miller Pty Ltd
 6/82 Smith Street
 Warragul, VIC, 3820
 e: info@taylormiller.com.au
 w: www.taylormiller.com.au
 ABN 96 153 508 199

DROUIN GOLF CLUB
 Stage 1
 Baw Baw Shire Council - PLA0133/18
 Roadworks and Drainage
 Signage & Linemarking Plan - 2
Drawing No. 1520-01-49 **Rev C**
 Sheet No. 49 of 50
FOR APPROVAL

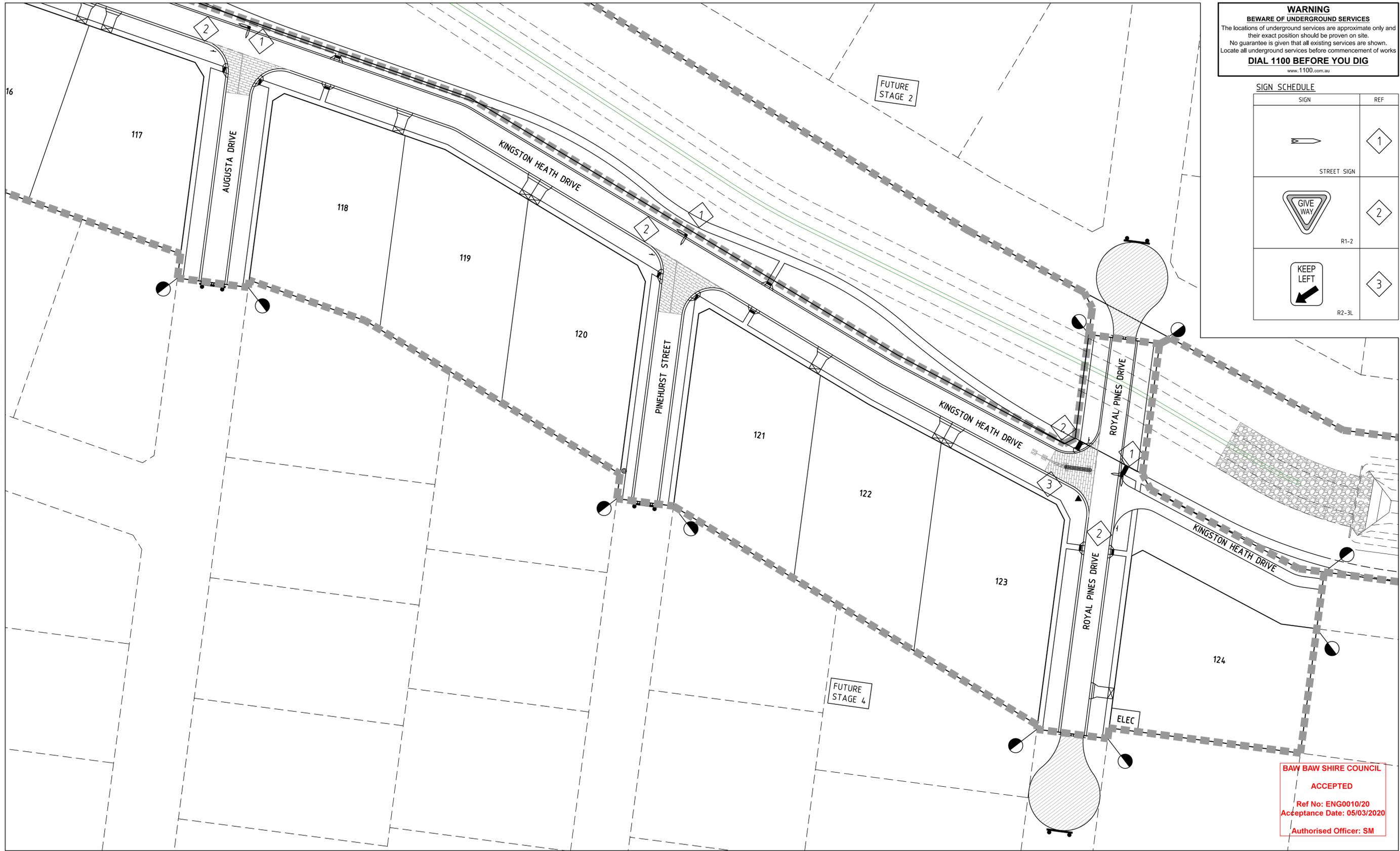
I:\work\1520 - drouin golf club\1520-01\dwg\1520-01-49.dwg

WARNING
BEWARE OF UNDERGROUND SERVICES
 The locations of underground services are approximate only and their exact position should be proven on site.
 No guarantee is given that all existing services are shown.
 Locate all underground services before commencement of works
DIAL 1100 BEFORE YOU DIG
 www.1100.com.au

SIGN SCHEDULE

SIGN	REF
	1
STREET SIGN	
	2
R1-2	
	3
R2-3L	

REFER TO DRAWING 1520-01-49 FOR CONTINUATION

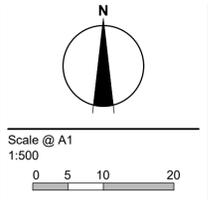


BAW BAW SHIRE COUNCIL
ACCEPTED
 Ref No: ENG0010/20
 Acceptance Date: 05/03/2020
 Authorised Officer: SM

REVISION	DATE	DES/DF	APPD
C	28.02.20	AC	KT
B	18.11.19	AC	KT
A	13.06.19	AC	KT

Principal
 Sowsee Pty Ltd
 9 Burke Street
 Warragul, VIC, 3820

Designed
 A.Cantwell
 Drawn
 A.Cantwell
 Checked
 M.Warry
 Authorised
 K.Taylor
 Date
 January, 2019

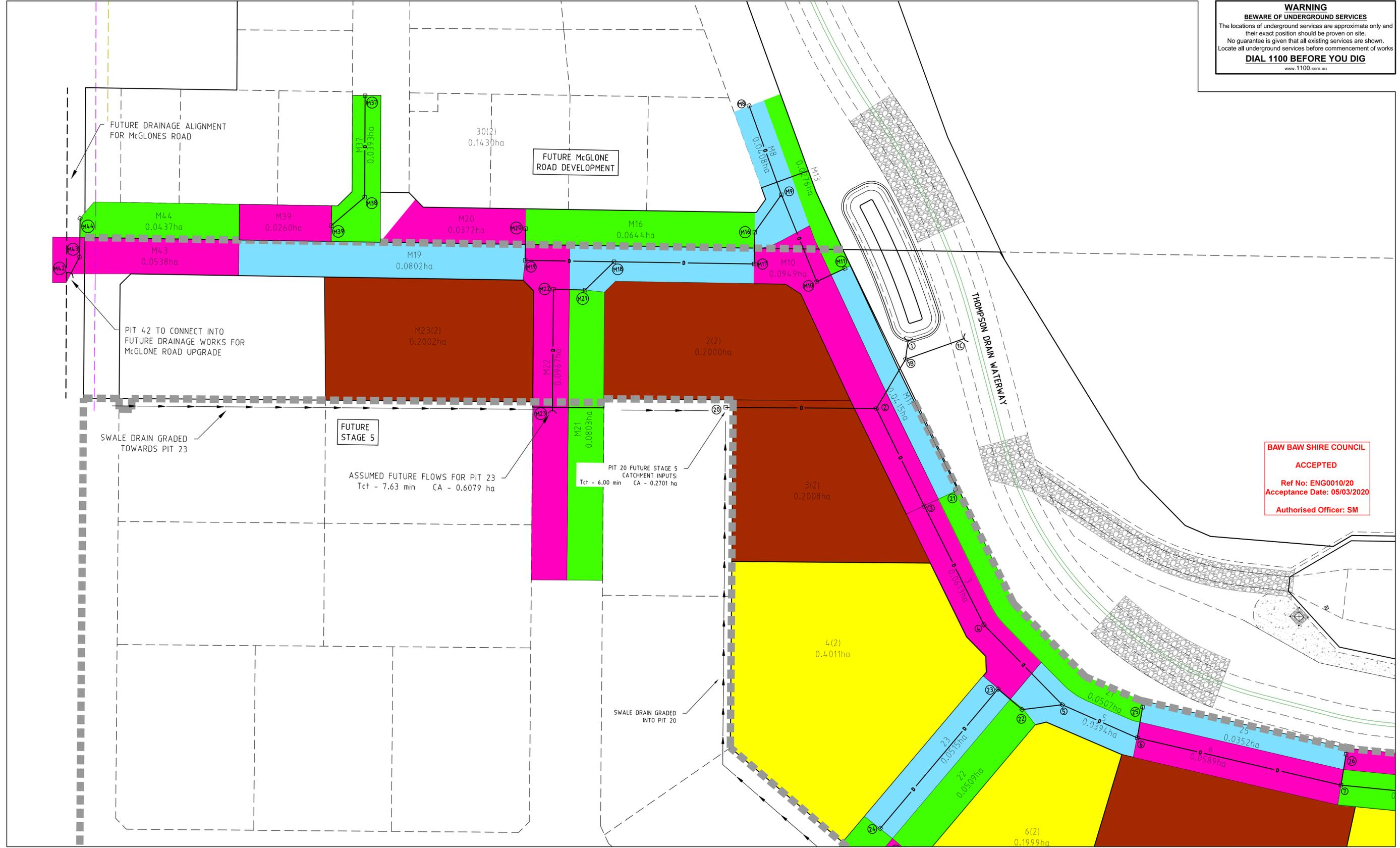


© Taylor Miller Pty Ltd
 ABN 96 153 508 199
 These designs and drawings are the copyright of Taylor Miller Pty Ltd.
 The drawing shall not be reproduced or copied, in whole or part, without the written permission of Taylor Miller Pty Ltd.
 The contents of this drawing are electronically generated, are confidential and may only be used for the purpose for which they are intended.

TAYLOR MILLER CONSULTING
 CIVIL ENGINEERING • PROJECT MANAGEMENT
 Taylor Miller Pty Ltd
 6/82 Smith Street
 Warragul, VIC, 3820
 e: info@taylormiller.com.au
 w: www.taylormiller.com.au
 ABN 96 153 508 199

DROUIN GOLF CLUB
 Stage 1
 Baw Baw Shire Council - PLA0133/18
 Roadworks and Drainage
 Signage & Linemarking Plan - 3
Drawing No. 1520-01-50 **Rev C**
 Sheet No. 50 of 50
FOR APPROVAL

WARNING
BEWARE OF UNDERGROUND SERVICES
 The locations of underground services are approximate only and their exact position should be proven on site. No guarantee is given that all existing services are shown. Locate all underground services before commencement of works
DIAL 1100 BEFORE YOU DIG
 www.1100.com.au



BAW BAW SHIRE COUNCIL
ACCEPTED
 Ref No: ENG0010/20
 Acceptance Date: 05/03/2020
 Authorised Officer: SM

REFER TO DRAWING 1520-01-97 FOR CONTINUATION

REVISION	DATE	DES/DF	APPD
C	28.02.20	AC	KT
B	18.11.19	AC	KT
A	13.06.19	AC	KT

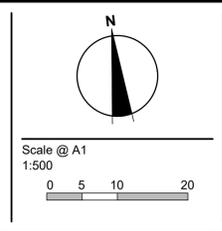
AMENDED AS PER BAW BAW SHIRE COUNCIL COMMENTS, RECEIVED 26.02.2020

DRAINAGE AND LOT LAYOUT AMENDED AS PER ELECTRICAL MARK-UPS

INITIAL ISSUE

Principal
 Sowsee Pty Ltd
 9 Burke Street
 Warragul, VIC, 3820

Designed
 A.Cantwell
 Drawn
 A.Cantwell
 Checked
 M.Warry
 Authorised
 K.Taylor
 Date
 January, 2019



© Taylor Miller Pty Ltd
 ABN 96 153 508 199
 These designs and drawings are the copyright of Taylor Miller Pty Ltd.
 The drawing shall not be reproduced or copied, in whole or part, without the written permission of Taylor Miller Pty Ltd.
 The contents of this drawing are electronically generated, are confidential and may only be used for the purpose for which they are intended.

TAYLOR MILLER CONSULTING
 CIVIL ENGINEERING • PROJECT MANAGEMENT

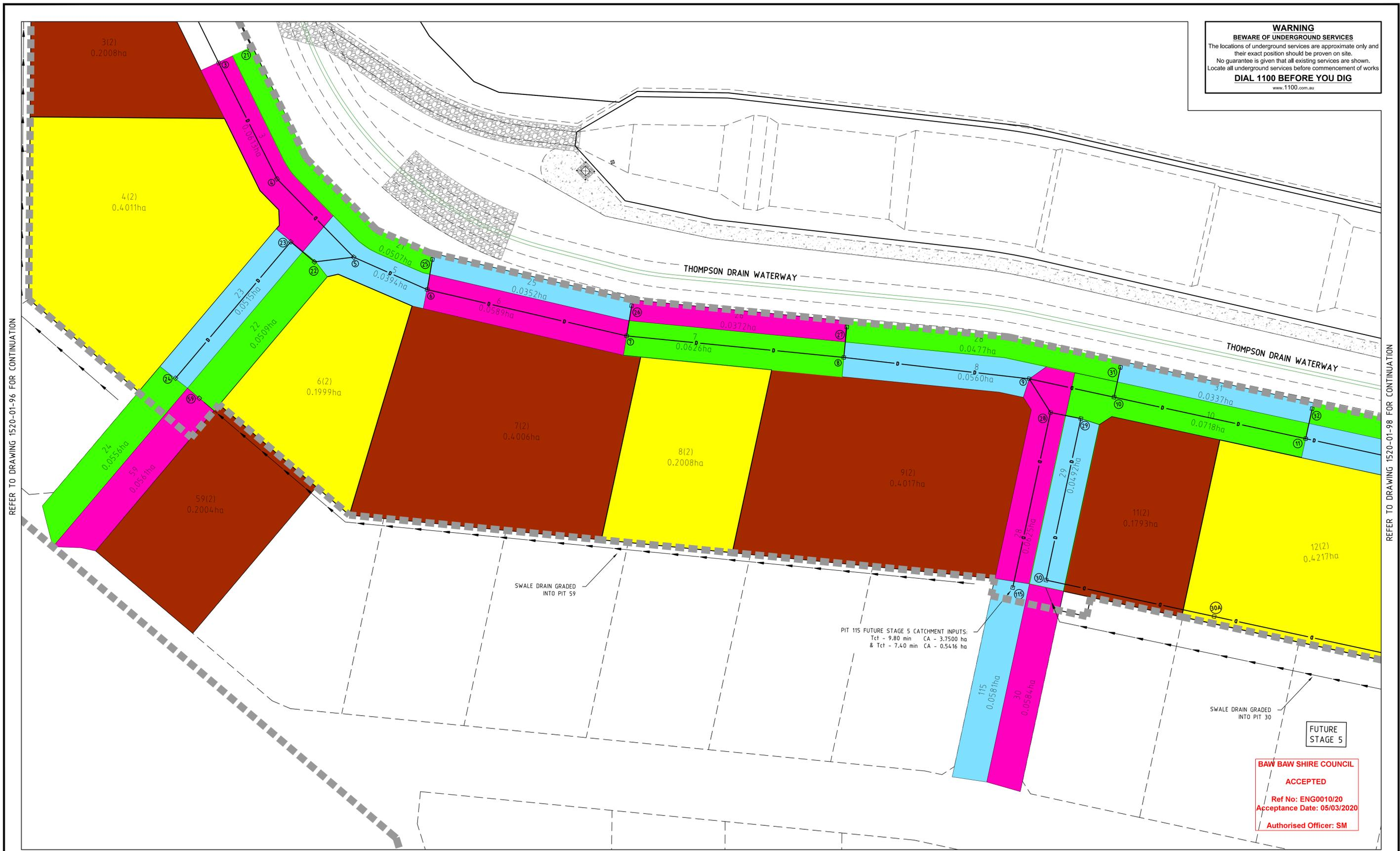
Taylor Miller Pty Ltd
 6/82 Smith Street
 Warragul, VIC, 3820
 e: info@taylormiller.com.au
 w: www.taylormiller.com.au
 ABN 96 153 508 199

DROUIN GOLF CLUB
 Stage 1
 Baw Baw Shire Council - PLA0133/18
 Roadworks and Drainage
 Catchment Plan - 1

Drawing No. 1520-01-96 Rev C
 Sheet No. 01 of 04

FOR APPROVAL

WARNING
BEWARE OF UNDERGROUND SERVICES
 The locations of underground services are approximate only and their exact position should be proven on site.
 No guarantee is given that all existing services are shown.
 Locate all underground services before commencement of works.
DIAL 1100 BEFORE YOU DIG
 www.1100.com.au



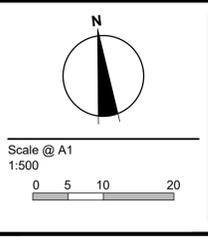
REFER TO DRAWING 1520-01-96 FOR CONTINUATION

REFER TO DRAWING 1520-01-98 FOR CONTINUATION

REVISION	DATE	DES/DF	APPD
C	28.02.20	AC	KT
B	18.11.19	AC	KT
A	13.06.19	AC	KT

Principal
 Sowsee Pty Ltd
 9 Burke Street
 Warragul, VIC, 3820

Designed
 A.Cantwell
 Drawn
 A.Cantwell
 Checked
 M.Warry
 Authorised
 K.Taylor
 Date
 January, 2019



© Taylor Miller Pty Ltd
 ABN 96 153 508 199
 These designs and drawings are the copyright of Taylor Miller Pty Ltd.
 The drawing shall not be reproduced or copied, in whole or part, without the written permission of Taylor Miller Pty Ltd.
 The contents of this drawing are electronically generated, are confidential and may only be used for the purpose for which they are intended.

TAYLOR MILLER CONSULTING
 CIVIL ENGINEERING • PROJECT MANAGEMENT
 Taylor Miller Pty Ltd
 6/82 Smith Street
 Warragul, VIC, 3820
 e: info@taylormiller.com.au
 w: www.taylormiller.com.au
 ABN 96 153 508 199

DROUIN GOLF CLUB
 Stage 1
 Baw Baw Shire Council - PLA0133/18
 Roadworks and Drainage
 Catchment Plan - 2

Drawing No. 1520-01-97 Rev C
 Sheet No. 02 of 04

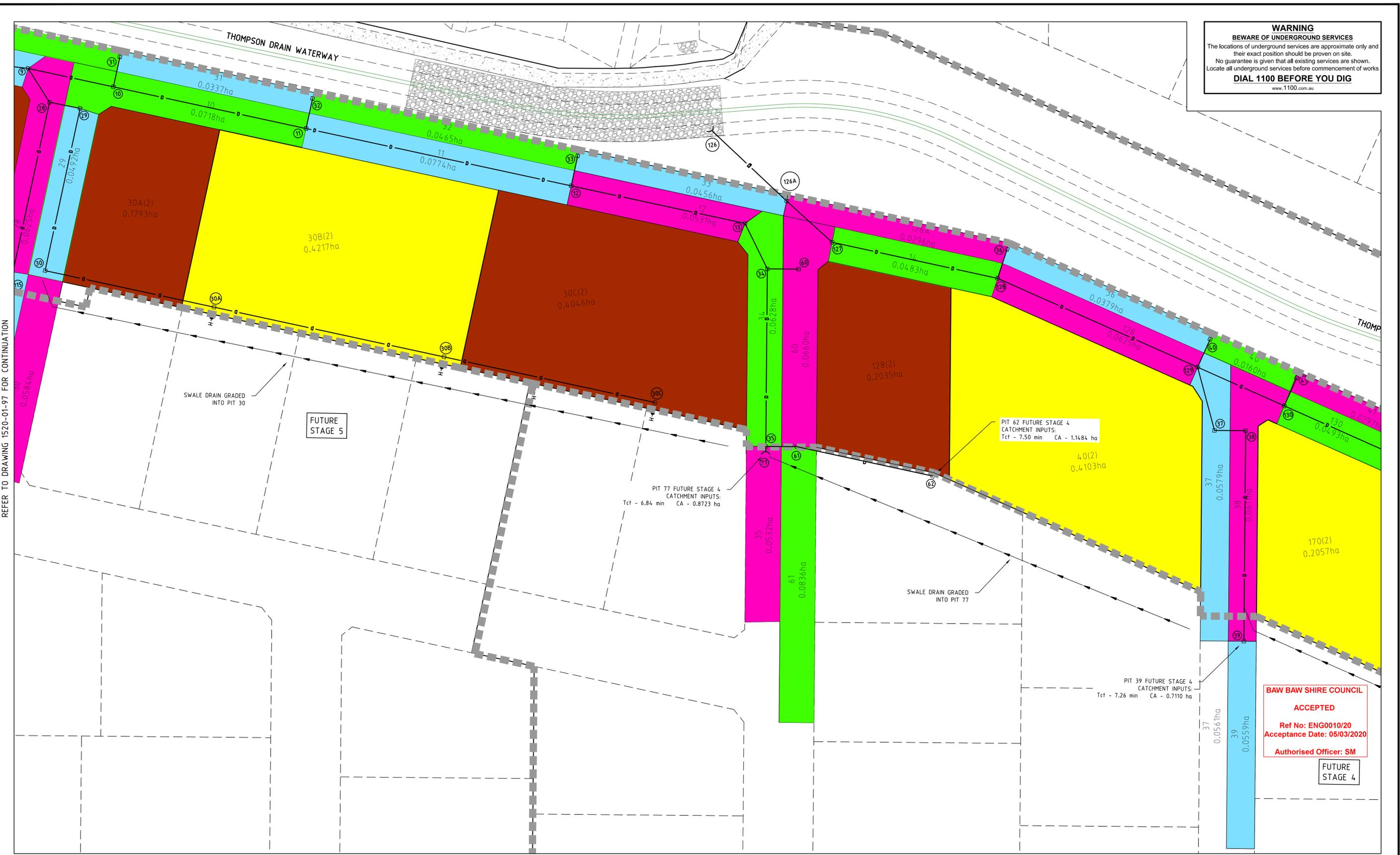
FOR APPROVAL

BAW BAW SHIRE COUNCIL
 ACCEPTED
 Ref No: ENG0010/20
 Acceptance Date: 05/03/2020
 Authorised Officer: SM

PIT 115 FUTURE STAGE 5 CATCHMENT INPUTS:
 Tct - 9.80 min CA - 3.7500 ha
 & Tct - 7.40 min CA - 0.5416 ha

FUTURE STAGE 5

WARNING
BEWARE OF UNDERGROUND SERVICES
 The locations of underground services are approximate only and their exact position should be proven on site.
 No guarantee is given that all existing services are shown.
 Locate all underground services before commencement of works
DIAL 1100 BEFORE YOU DIG
 www.1100.com.au



REFER TO DRAWING 1520-01-97 FOR CONTINUATION

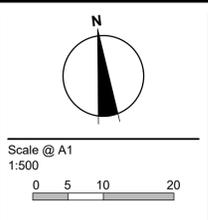
REFER TO DRAWING 1520-01-99 FOR CONTINUATION

BAW BAW SHIRE COUNCIL
 ACCEPTED
 Ref No: ENG0010/20
 Acceptance Date: 05/03/2020
 Authorised Officer: SM

REVISION	DATE	DES/DF	APPD
C	28.02.20	AC	KT
B	18.11.19	AC	KT
A	13.06.19	AC	KT

Principal
 Sowsee Pty Ltd
 9 Burke Street
 Warragul, VIC, 3820

Designed
A.Cantwell
 Drawn
A.Cantwell
 Checked
M.Warry
 Authorised
K.Taylor
 Date
January, 2019



© Taylor Miller Pty Ltd
 ABN 96 153 508 199
 These designs and drawings are the copyright of Taylor Miller Pty Ltd.
 The drawing shall not be reproduced or copied, in whole or part, without the written permission of Taylor Miller Pty Ltd.
 The contents of this drawing are electronically generated, are confidential and may only be used for the purpose for which they are intended.

TAYLOR MILLER CONSULTING
 CIVIL ENGINEERING • PROJECT MANAGEMENT

Taylor Miller Pty Ltd
 6/82 Smith Street
 Warragul, VIC, 3820
 e: info@taylormiller.com.au
 w: www.taylormiller.com.au
 ABN 96 153 508 199

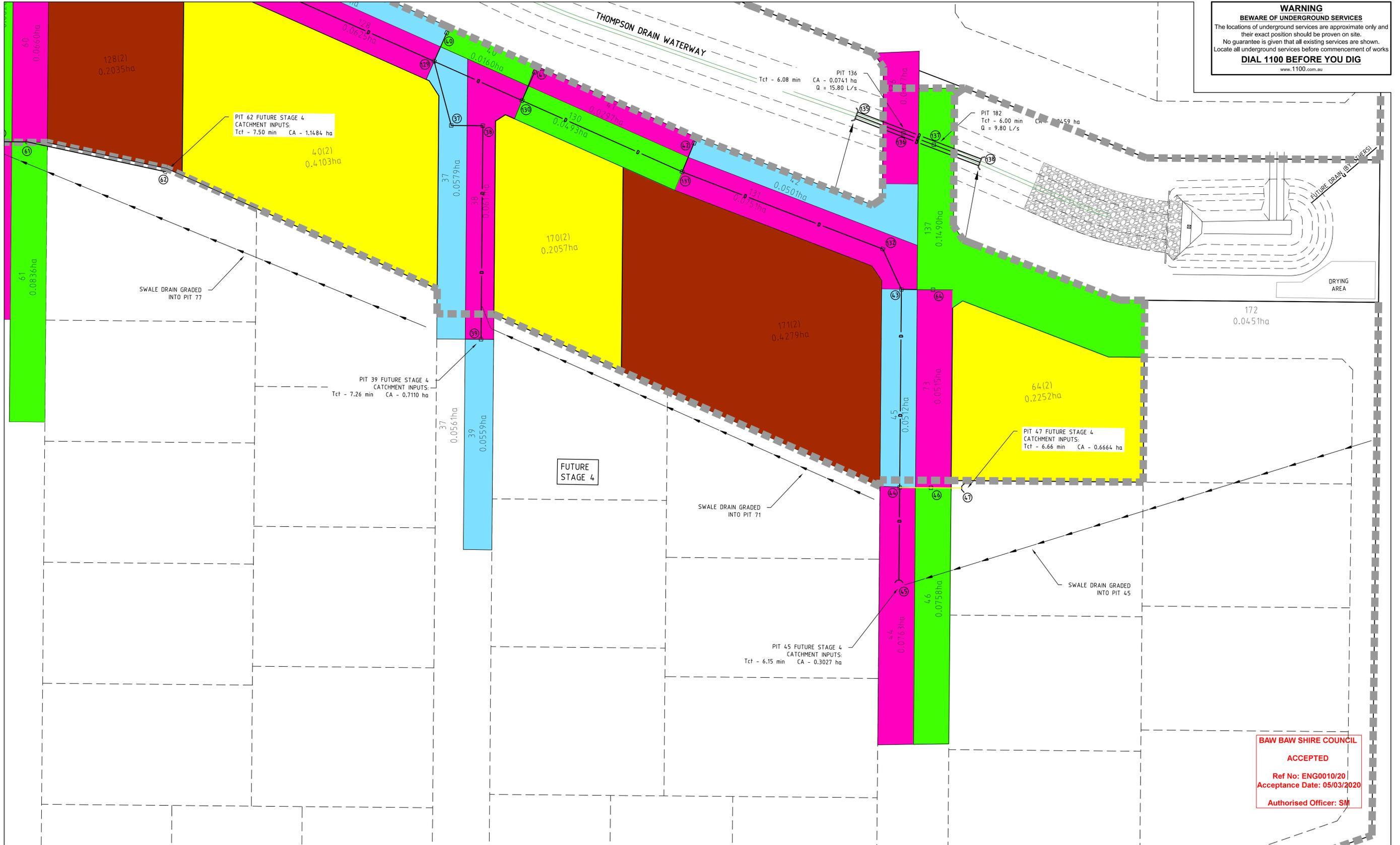
DROUIN GOLF CLUB
 Stage 1
 Baw Baw Shire Council - PLA0133/18
 Roadworks and Drainage
 Catchment Plan - 3

Drawing No. 1520-01-98 Rev C
 Sheet No. 03 of 04

FOR APPROVAL

REFER TO DRAWING 1520-01-98 FOR CONTINUATION

WARNING
BEWARE OF UNDERGROUND SERVICES
 The locations of underground services are approximate only and their exact position should be proven on site.
 No guarantee is given that all existing services are shown.
 Locate all underground services before commencement of works
DIAL 1100 BEFORE YOU DIG
 www.1100.com.au



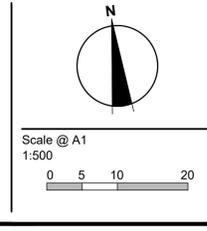
BAW BAW SHIRE COUNCIL
 ACCEPTED
 Ref No: ENG0010/20
 Acceptance Date: 05/03/2020
 Authorised Officer: SM

REVISION	DATE	DES/DF	APPD
C	28.02.20	AC	KT
B	18.11.19	AC	KT
A	13.06.19	AC	KT

AMENDED AS PER BAW BAW SHIRE COUNCIL COMMENTS, RECEIVED 26.02.2020
 DRAINAGE AND LOT LAYOUT AMENDED AS PER ELECTRICAL MARK-UPS
 INITIAL ISSUE

Principal
 Sowsee Pty Ltd
 9 Burke Street
 Warragul, VIC, 3820

Designed
 A.Cantwell
 Drawn
 A.Cantwell
 Checked
 M.Warry
 Authorised
 K.Taylor
 Date
 January, 2019



© Taylor Miller Pty Ltd
 ABN 96 153 508 199
 These designs and drawings are the copyright of Taylor Miller Pty Ltd.
 The drawing shall not be reproduced or copied, in whole or part, without the written permission of Taylor Miller Pty Ltd.
 The contents of this drawing are electronically generated, are confidential and may only be used for the purpose for which they are intended.

TAYLOR MILLER CONSULTING
 CIVIL ENGINEERING • PROJECT MANAGEMENT

Taylor Miller Pty Ltd
 6/82 Smith Street
 Warragul, VIC, 3820
 e: info@taylormiller.com.au
 w: www.taylormiller.com.au
 ABN 96 153 508 199

DROUIN GOLF CLUB
 Stage 1
 Baw Baw Shire Council - PLA0133/18
 Roadworks and Drainage
 Catchment Plan - 4

Drawing No. 1520-01-99
 Sheet No. 04 of 04

Rev C

FOR APPROVAL