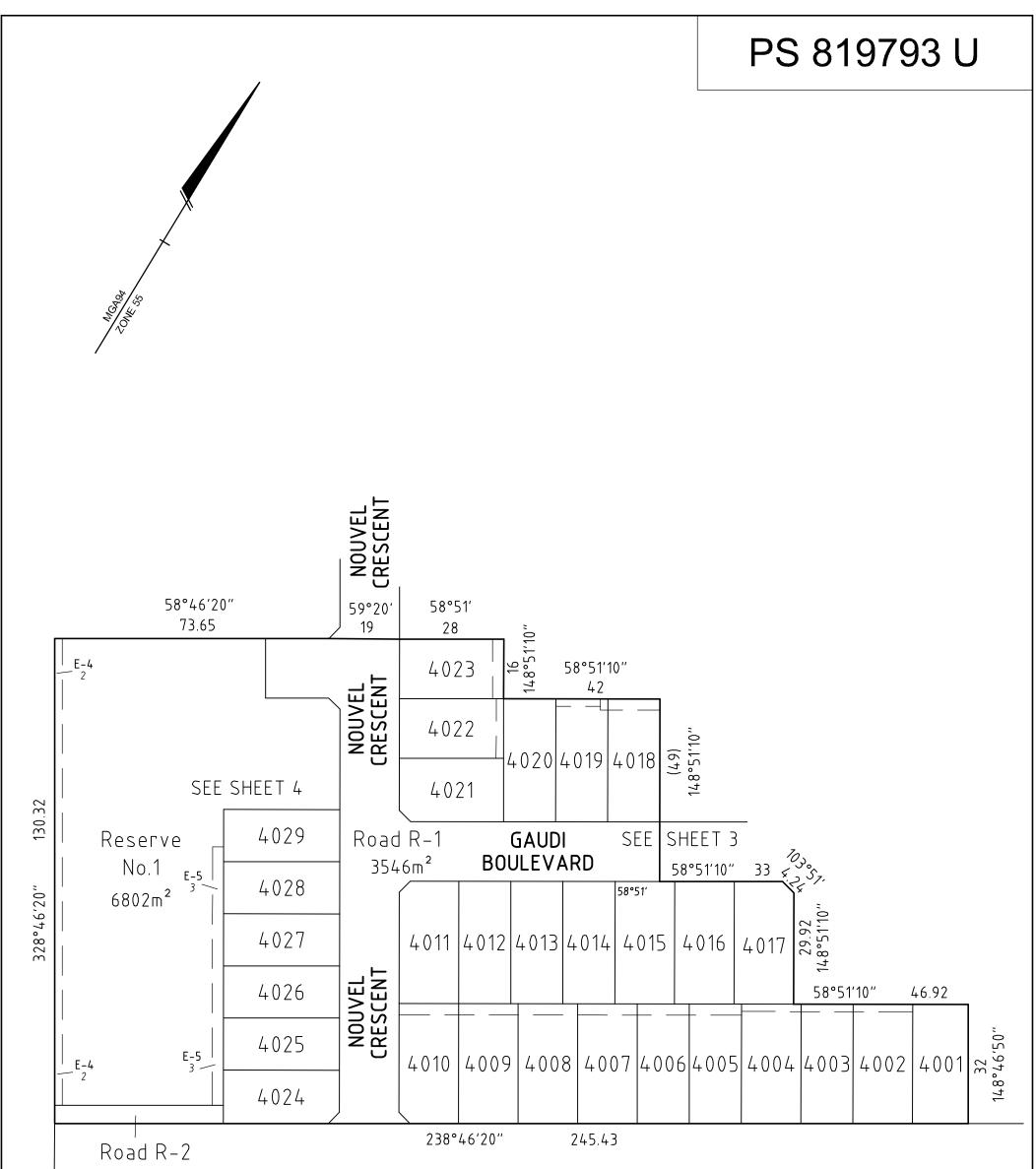
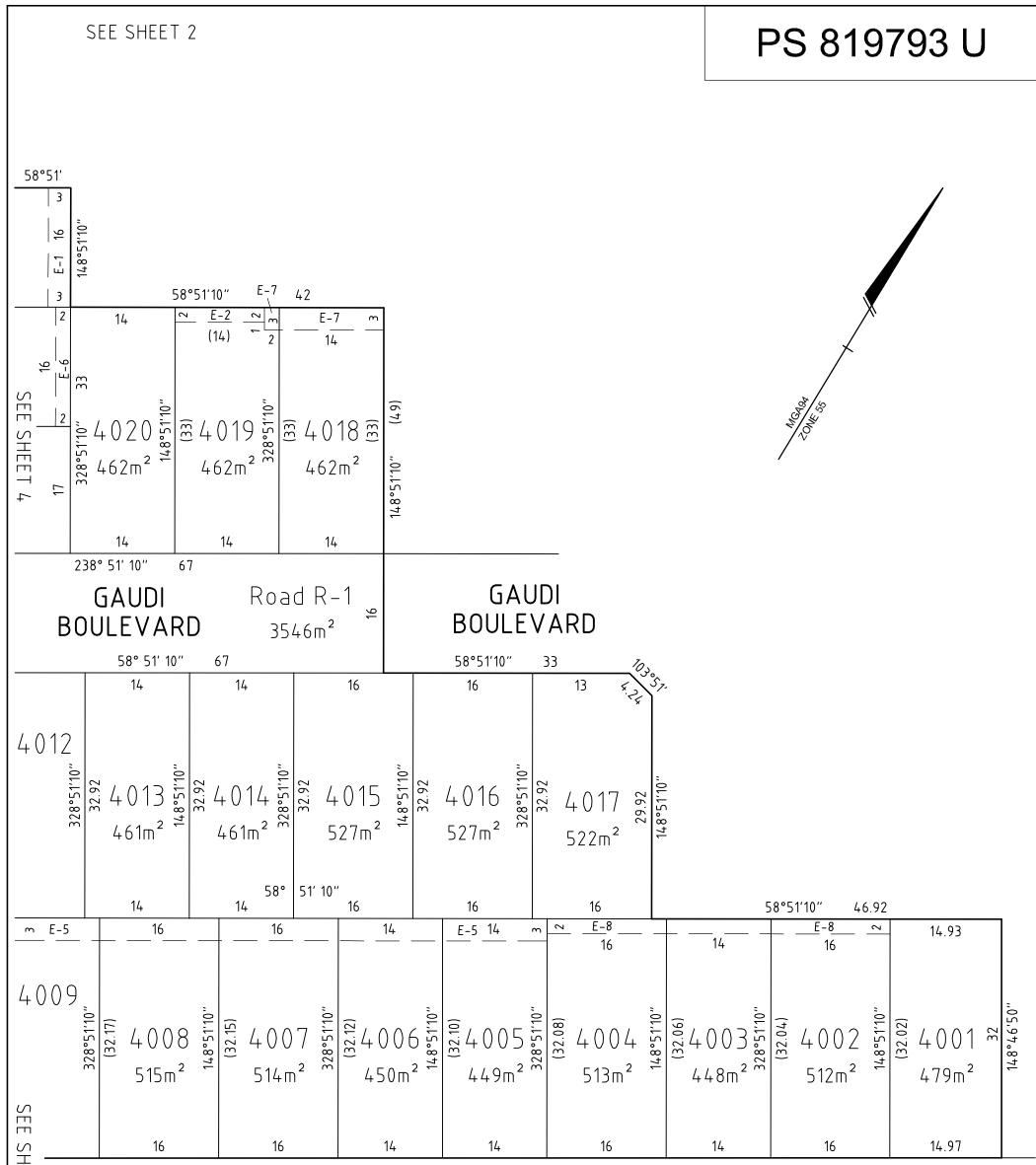
PLAN OF SUBDIVISION				EDIT	ION 1	PS 8 ⁻	19793 U	
LOCATION OF LAND PARISH: CORINELLA			Council Name: Bass Coast Shire Council Council Reference Number: 819793 Planning Permit Reference: 140310-4 SPEAR Reference Number: S126988P					
TOWNSHIP: CORI SECTION:	TOWNSHIP: CORINELLA SECTION:				Certification			
PART OF CROWN	ALLOTMENTS: 44 & 45 E:			This plan is certified under section 6 of the Subdivision Act 1988 Public Open Space				
LAST PLAN REFE	RENCE: Lot D PS 815321 L			A requirement for public open space under section 18 of the Subdivision Act 1988 has been made and the requirement has not been satisfied at Certification Digitally signed by: BIMAL NARAYAN for Bass Coast Shire Council on 04/12/2018				
POSTAL ADDRES (at time of subdivision)	S: Gaudi Boulevard, Corinella	3984						
MGA CO-ORDINA (of approx centre of lan in plan)		ZONE: 55 GDA 94						
VESTIN	NG OF ROADS AND/OR R			NOTATIONS Other Purpose of Plan				
Road R-1 Road R-2	Bass Coast Shi Bass Coast Shi			1. Removal of the Easement shown as E-3 on PS 815321L, being a Carriageway Easement in favour of Bass Coast Shire Council, created in PS 809517C.				
Reserve No.1 Bass Coast Shire Council			2. Removal of the Easement shown as E-8 on PS 815321L, being a Carriageway Easement in favour of Bass Coast Shire Council, created in PS 815321L.					
	NOTATIONS DEPTH LIMITATION: 15.24m (Crown Allotment 45 Only)			3. Removal of part of the Easement shown as E-9 on PS 815321L, being a Drainage Easement in favour of Bass Coast Shire Council, created in PS 743475T.				
SURVEY: This plan is based on survey. STAGING: This is not a staged subdivision. Planning Permit No. 140310 This survey has been connected to permanent marks No(s).				<u>Grounds for all Removals</u> Schedule 5 Clause 14 of the Road Management Act 2004.				
In Proclaimed Survey	Area No. 88 000 (both inclusive) have been omit	tted from this	Plan.					
				NFORMAT				
LEGEND: A - Appurt	tenant Easement E - Encumbering	Easement F Width		ng Easement (F	Road)			
E-1	Purpose	(Metres)		igin		Land Benefited/In Favour Of Bass Coast Shire Council		
E-1	Sewerage	3	PS 809517C PS 809517C			Westernport Region Water Corporation		
E-2 & E-7	Drainage	See Plan	PS 809517C PS 815321L			Bass Coast Shire Council		
E-4	Drainage	2	PS 815321L PS 743475T			Bass Coast Shire Council		
E-5	Drainage	3	PS 743475T This Plan			Bass Coast Shire Council		
E-5	Sewerage	3	This Plan		\	Westernport Region Water Corporation		
E-6	Sewerage	2	PS 809517C		Westernport Region Water Corporation			
E-7	Sewerage	3	PS 815321L			Westernport Region Water Corporation		
E-8	Sewerage	2	This Plan			Westernport Region Water Corporation		
NOBELIUS	LAND SURVEYORS P.O. BOX 461		RVEYORS FILE REF: 14981-S4			ORIGINAL SHEET SIZE: A3	SHEET 1 OF 4	
PAKENHAM 3810 Ph 03 5941 4112 mail@nobelius.com.au Digitally signed by: Surveyor, Surveyor's Plan Ver 04/12/2018, SPEAR			lan Version (C)	,	ius, Licensed			

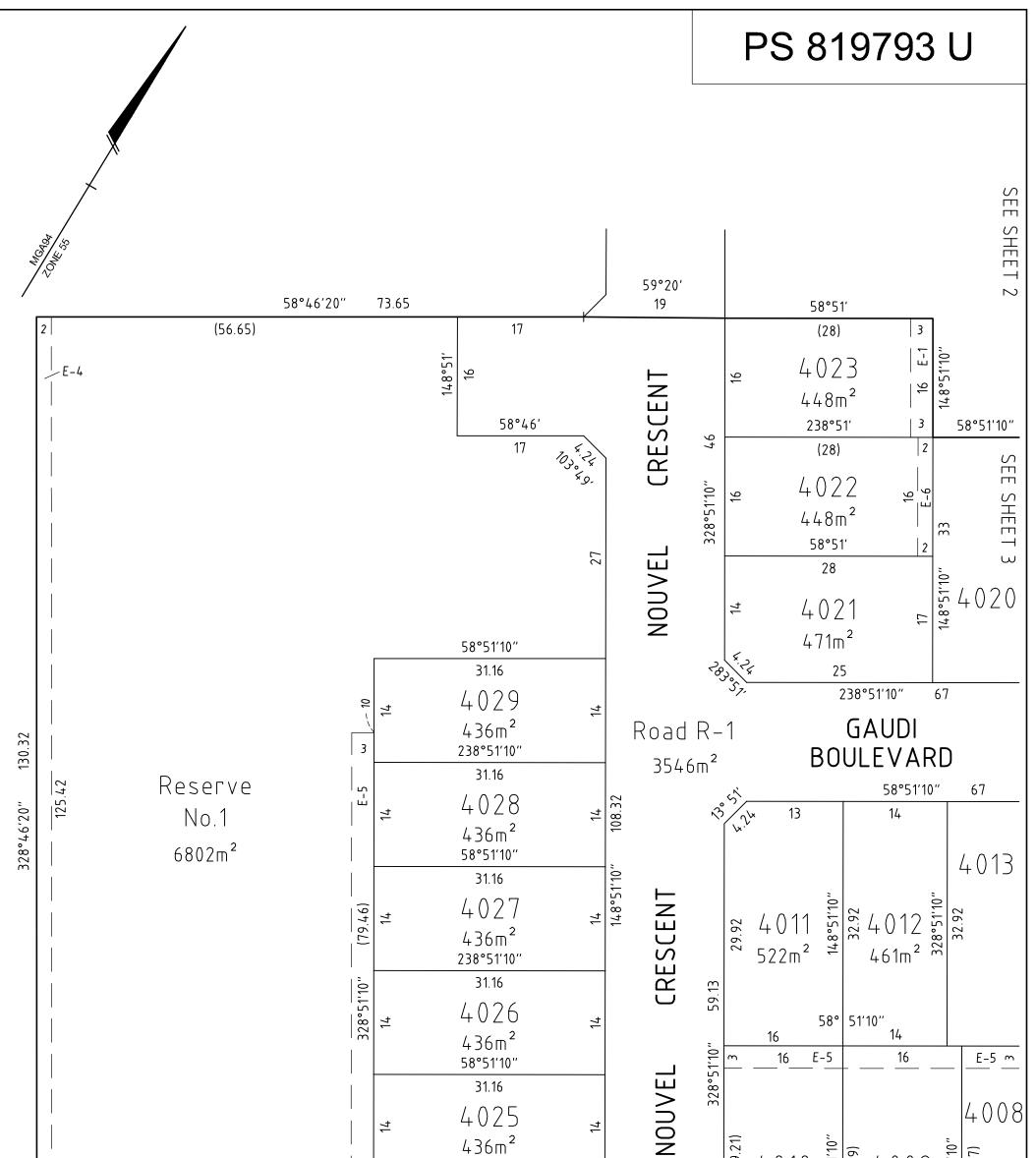


CUTHBERT STREET

NOBELIUS LAND SURVEYORS	SCALE 1:1000	10 0 10 20 30 40	ORIGINAL SHEET SIZE: A3	SHEET 2
P.O BOX 461 PAKENHAM 3810 Ph 03 5941 4112 mail@nobelius.com.au	Surveyor, Surveyor's Plan	by: Benjamin Stephen Nobelius, Licensed Version (C), EAR Ref: S126988P	Digitally signed by: Bass Coast Shire Council, 04/12/2018, SPEAR Ref: S126988P	



238°46'20" 24	5.43			
C	UTHBERT	STREET		
NOBELIUS LAND SURVEYORS	SCALE	5 0 5 10 15 20	ORIGINAL SHEET	SHEET 3
	1:500		SIZE: A3	SHEET O
PAKENHAM 3810 Ph 03 5941 4112 mail@nobelius.com.au	Digitally signed Surveyor, Surveyor's Plan	by: Benjamin Stephen Nobelius, Licensed	Digitally signed by: Bass Coast Shire Council, 04/12/2018, SPEAR Ref: S126988P	



E-4 58°46'20'' 2 (45.31) 8 45.30	4.90 <u>~ E-5</u> 14.36	238°51'10" 31.16 4024 443m ² 28.16	رقي جن جن 11.32	22	ε 4010 511m ²	148°51' (32.19 (32.19 (32.17 (32.17 (32.17 (32.17)	SEE SHEE	
/ Road R-2 222m ²	CUT	HBERT		STREE	238°46'20″ 245 ET	.43	Тω	
NOBELIUS LAND SURVEYORS	SCALE 1:500	5 0 LL	5 10 I I IGTHS ARE IN METRES	15 20	ORIGINAL SHEET SIZE: A3	SHEET 4		
P.O BOX 461 PAKENHAM 3810 Ph 03 5941 4112 mail@nobelius.com.au	Surveyor, Surveyor's Pla	Digitally signed by: Benjamin Stephen Nobelius, Licensed Surveyor, Surveyor's Plan Version (C), 04/12/2018, SPEAR Ref: S126988P				Digitally signed by: Bass Coast Shire Council, 04/12/2018, SPEAR Ref: S126988P		