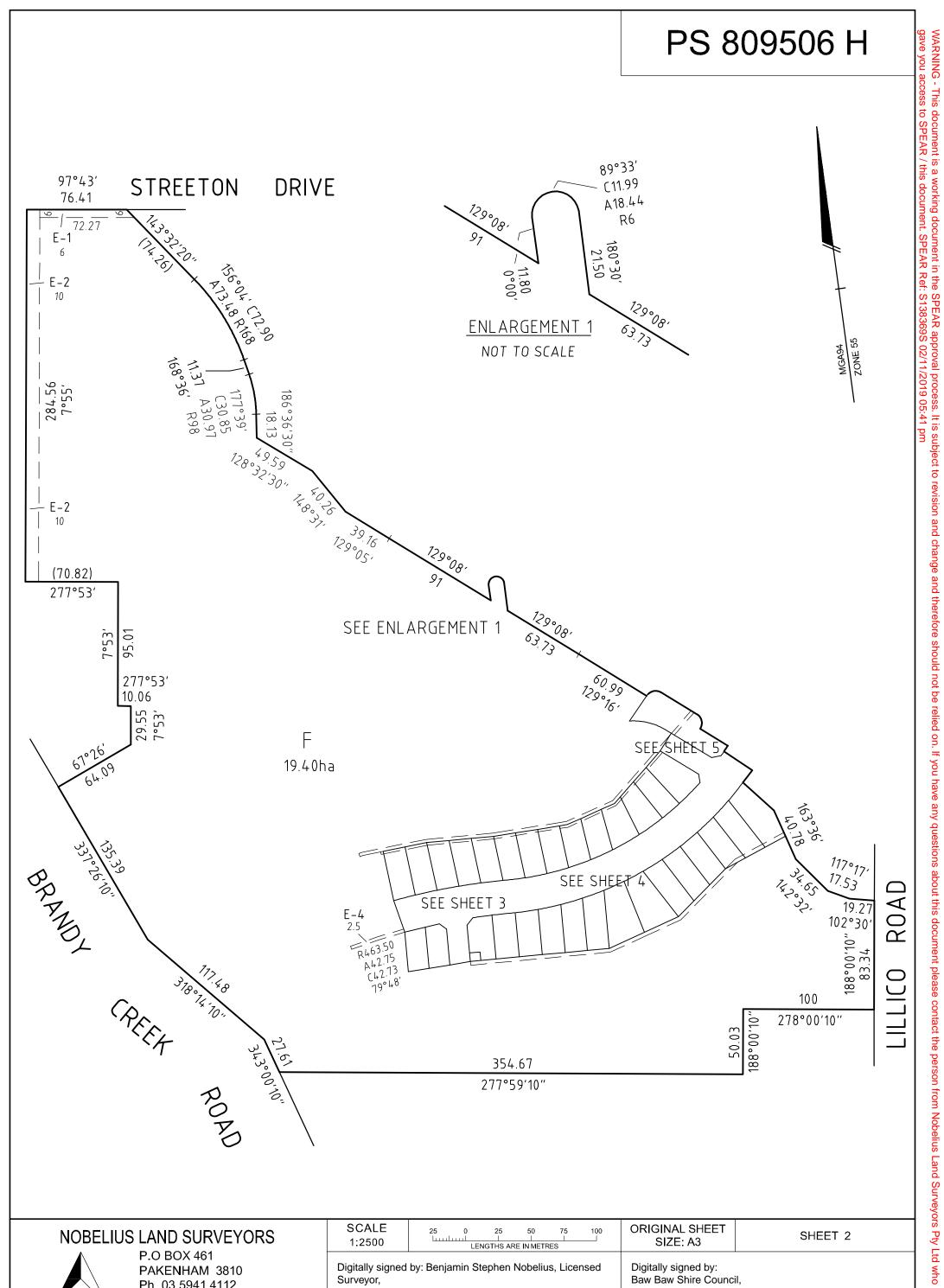
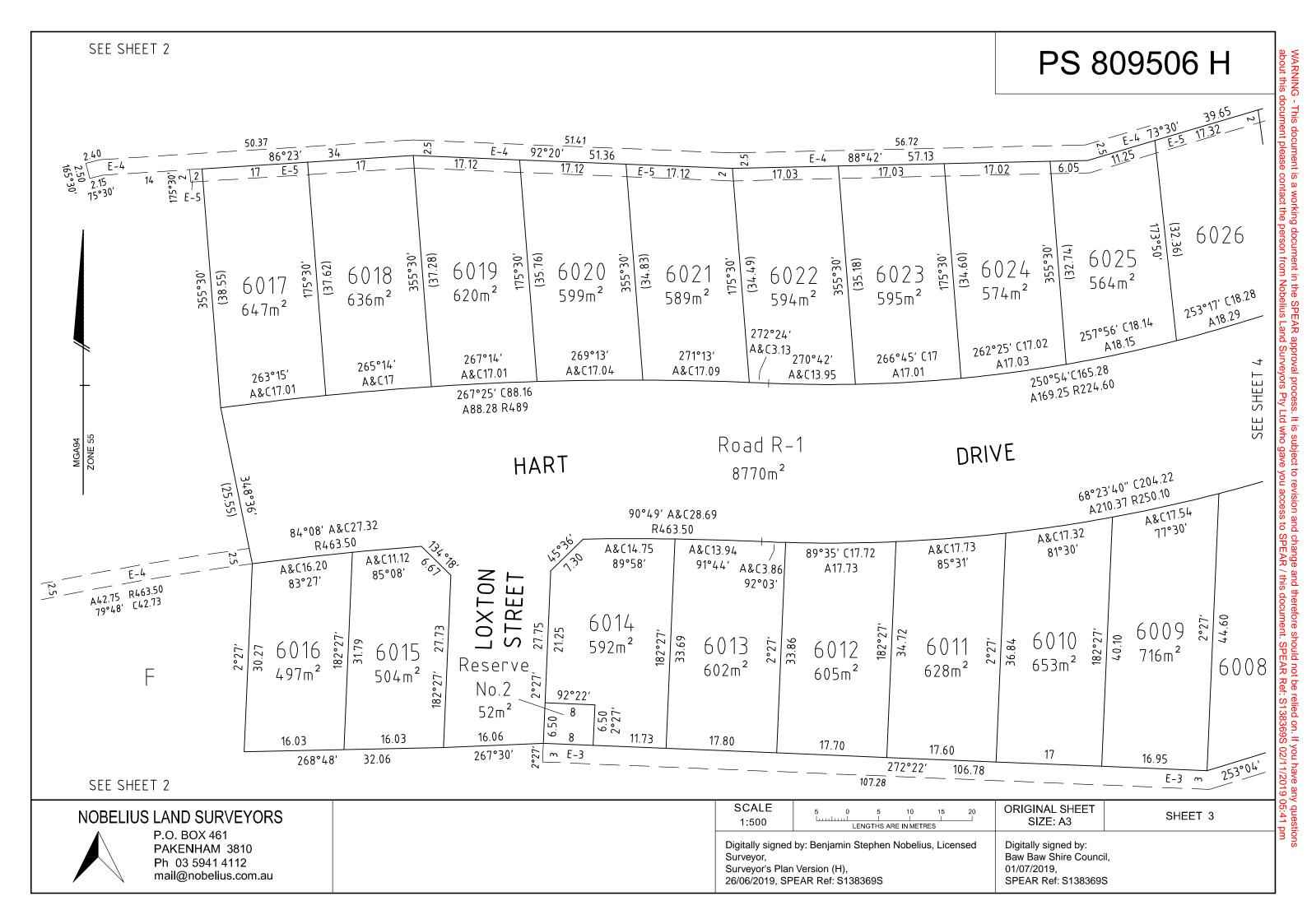
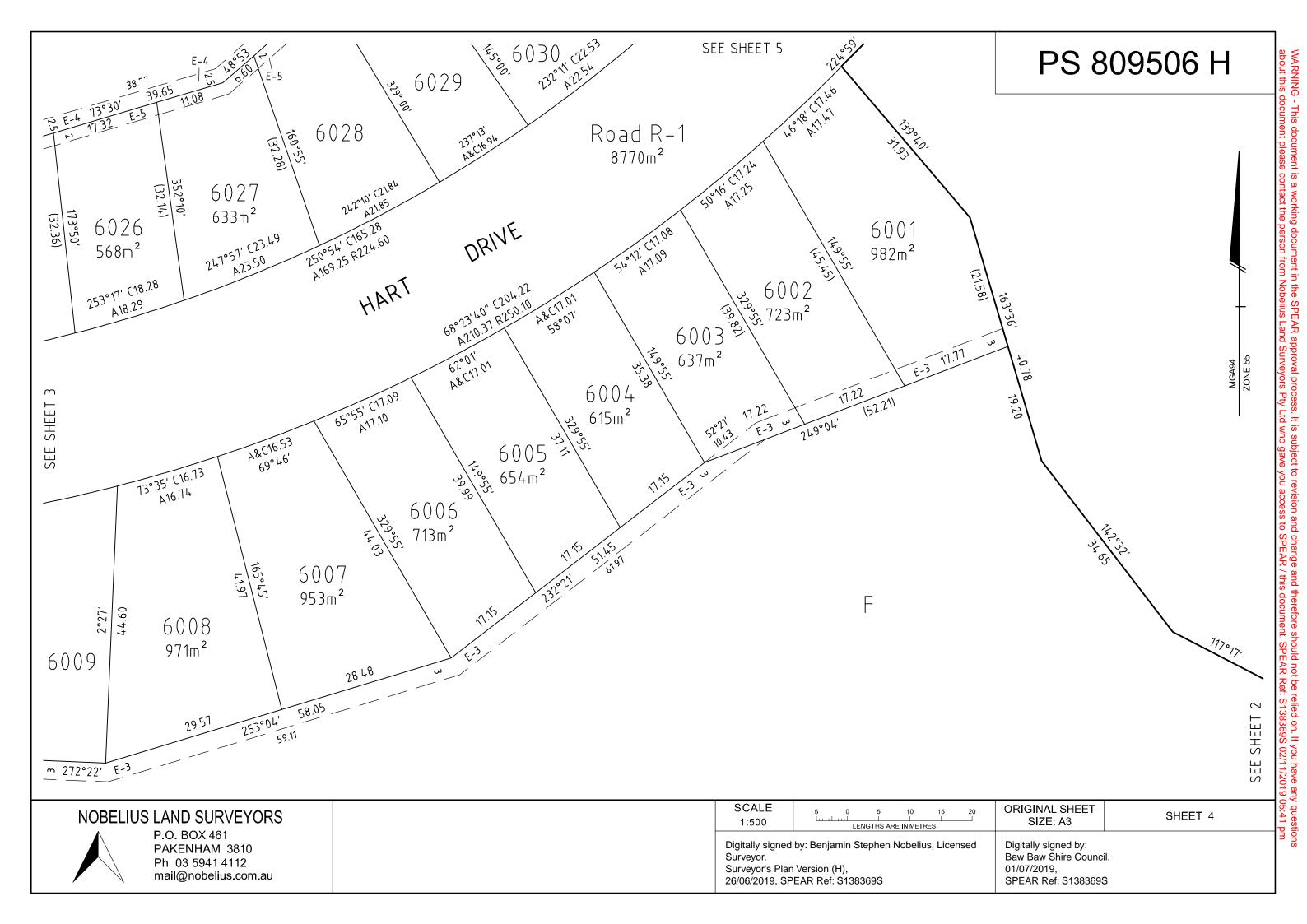
PL	AN OF SUBDIVIS	ION		EDITION 1	PS 8	309506 H
LOCATION OF LAND			Council Name: Baw Baw Shire Council			
PARISH: Droi				Council Reference Number: PSB0035/19 Planning Permit Reference: PLA0130/16		
				SPEAR Reference Number: S138369S		
SECTION:				Certification		
	TMENT: 61 (PT)			This plan is certified under section 6 of the Subdivision Act 1988		
				Public Open Space		
TITLE REFERI	ENCE: Vol. Fol.			A requirement for public open space under section 18 of the Subdivision Act 1988 has been made and the requirement has not been satisfied at Certification		
LAST PLAN RE	EFERENCE: Lot E PS 809505 K			Digitally signed by: Sarah Prime for Baw Baw Shire Council on 01/07/2019		
POSTAL ADDF (at time of subdivis	RESS: 390 Brandy Creek Road, W sion)	/arragul 382	20			
MGA CO-ORD (of approx centre o in plan)		ZONE: 55 GDA 94				
VESTING OF ROADS AND/OR RESERVES				NOTATIONS		
IDENTIFIE			Area of land in plan: 22.40ha			
Road R-1		Baw Baw Shire Council		Comprising of - 30 Lots: 1.9 1 Balance L		
	Reserve No.1 Baw Baw Shire Council		1 Road: 877	′0m²		
Reserve No.2 AusNet Electricity Services Pty Ltd			eserve: 1478m² eserve: 52m²			
	NOTATIONS					
DEPTH LIMITATIO	ON: DOES NOT APPLY					
This plan is based STAGING: This is not a stage Planning Permit N This survey has be	ed subdivision.	80 & 209				
In Proclaimed Sur		00 4 200				
Lot numbers 1 to	6000 (both inclusive) have been omitt	ed from this F	<sup>o</sup> lan.			
				NFORMATION		
Easement	ppurtenant Easement E - Encumbering Purpose	Width	R - Encumberii	ng Easement (Road) Origin	Land Por	efited/In Favour Of
Reference		(Metres)		Ungin	Land Benefited/In Favour Of	
E-1	Pipeline or Ancillary Purposes	6		PS 809501 T	Central Gippsland Region Water Corporation	
E-2	Water Supply	10		Land Acquisition and ation Act 1986 X 275695X	Central Gippsiand Region Water Authori	
E-3 & E-4	Pipeline or Ancillary Purposes	See Plan	This Plan		Central Gippsland Region Water Authority	
E-3 & E-5	Drainage	See Plan		This Plan	Baw Baw Shire Council	
NOBEL	IUS LAND SURVEYORS	SURVEYOR	S FILE REF:	13983-S6	ORIGINAL SHEET SIZE: A3	SHEET 1 OF 5
	P.O. BOX 461 PAKENHAM 3810 Ph 03 5941 4112 mail@nobelius.com.au	Surveyor,	ned by: Benjami Plan Version (H)	n Stephen Nobelius, Licensed		

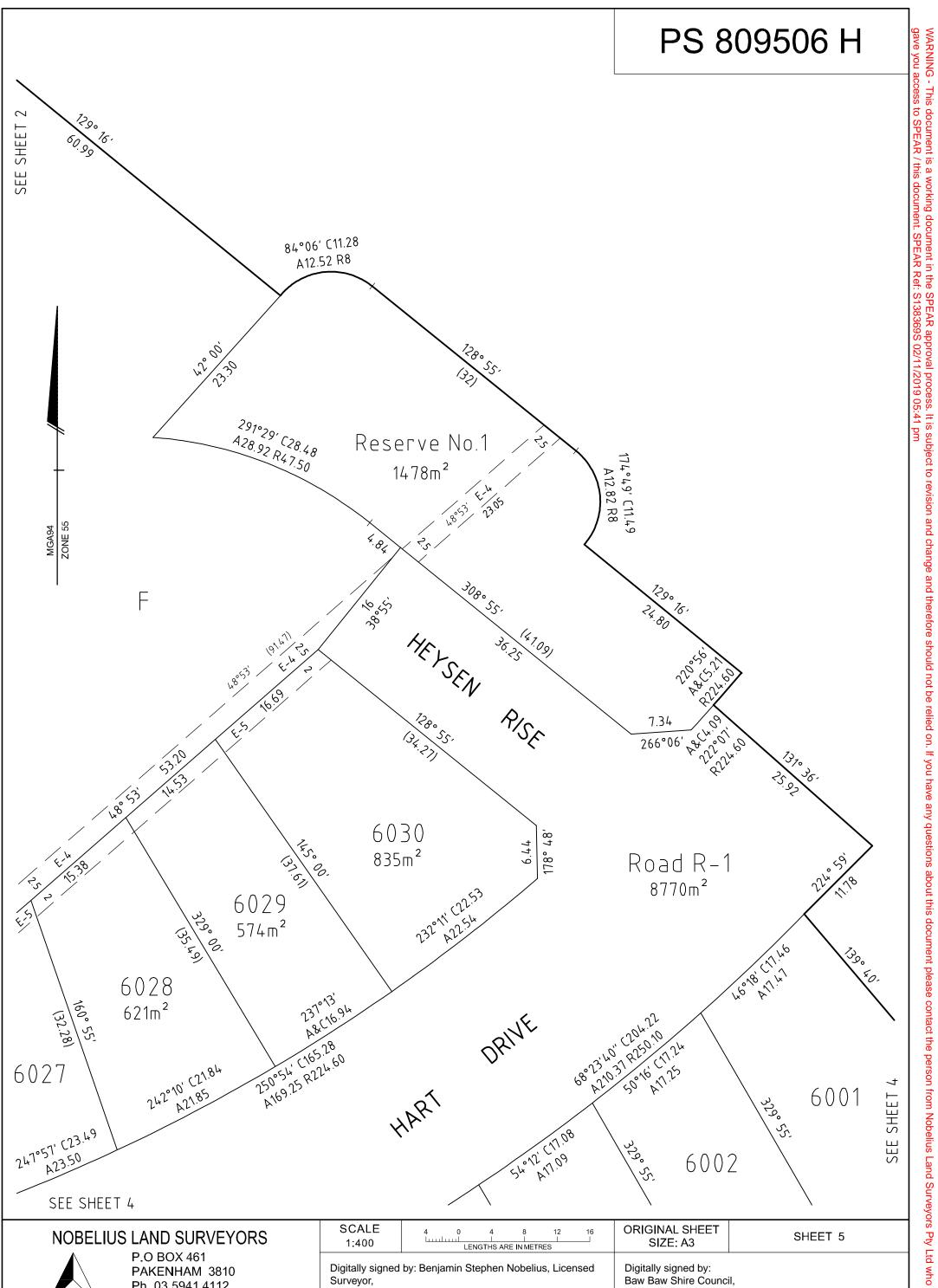
E-	3 & E-4	Pipeline or Ancillary Purposes	See Plan	This Plan	Central Gippsland Region Water Authority	
E-	3 & E-5	Drainage	See Plan	This Plan	Baw Baw Shire Council	
	NOBELIUS LAND SURVEYORS P.O. BOX 461 PAKENHAM 3810 Ph 03 5941 4112 mail@nobelius.com.au		SURVEYORS FILE REF: 13983-S6		ORIGINAL SHEET SIZE: A3	SHEET 1 OF 5
			Digitally signed by: Benjamin Stephen Nobelius, Licensed Surveyor, Surveyor's Plan Version (H), 26/06/2019, SPEAR Ref: S138369S			



Refer Di		354.67 277°59'10"	50.03	000'10" 000 880	
NOBELIUS LAND SURVEYORS	SCALE 1:2500	25 0 25 50 75 100	ORIGINAL SHEET SIZE: A3	SHEET 2	
P.O BOX 461 PAKENHAM 3810 Ph 03 5941 4112 mail@nobelius.com.au	Ph 03 5941 4112 Surveyor,		Digitally signed by: Baw Baw Shire Council, 01/07/2019, SPEAR Ref: S138369S		







5027 247°57' C23.49 247°57' C23.49 247°57' C23.49 SEE SHEET 4	214.60	ART DRIVE 068°23'4	20422 37 R250.10 23 R250.10 23 R250.10 23 R250.10 24 25 600	2 55 6001	SEE SHEET 4
NOBELIUS LAND SURVEYORS	SCALE 1:400	4 0 4 8 12 16	ORIGINAL SHEET SIZE: A3	SHEET 5	
P.O BOX 461	Digitally signed by: Benjamin Stephen Nobelius, Licensed Surveyor, Surveyor's Plan Version (H), 26/06/2019, SPEAR Ref: S138369S		Digitally signed by:		